



Essentials Utility Search Report

For the following location:

Growing Concerns Garden Centre, 2 Wick Lane,

Tower Hamlets, Greater London, E3 2NA

Client:

Caroline Walker

Co-ordinates:

536905.000.184116.200

Reference:

GRS00347/GS-1953602

Search Date:

11/03/2015









Thank you for your Utility Search Report order. You have selected one of several report options developed to suit the specific needs of our different customers. The range comprises:

Utility Essentials

The Utility Essentials report gives visibility of the 5 key services – Gas, Electric, Water, Sewage and British Telecom, supplied for areas of up to 25 hectares. The Essentials report is ideal for remote sites where only the main utilities providers are likely to be present or projects where the aim is merely to check the availability of the main utilities e.g. in the planning stages of a new development. All available information is collated and delivered as a single report in 5 working days with any outstanding information being delivered as soon as it is available.

Utility Premium

The Utility Premium report provides comprehensive information about all services affecting your site, including: Gas and Oil Pipelines; mains Water and Sewerage; Telecoms and fibre-optic cables; and transportation networks. This report is ideal when comprehensive information is required for your site, ensuring you are managing your risk and avoiding expensive delays. Supplied for areas of up to 25 hectares, all available information is gathered, collated and supplied as a single report within 10 working days, with any outstanding information being delivered as soon as it is available. Please note, a search of Vtesse Networks Ltd is not included in this report. If you require a Vtesse Networks Ltd search this is available through our Utility Singles Telecoms report.

Utility Fast-track

The Utility Fast-track report delivers all the information of a Premium report (Gas and Oil Pipelines; mains Water and Sewerage; Telecoms and fibre-optic cables; and transportation networks) but with all available supplier responses being collated in a report and delivered to you within 5 working days, with any outstanding information being delivered as soon as it is available. Please note, a search of Vtesse Networks Ltd is not included in this report. If you require a Vtesse Networks Ltd search this is available through our Utility Singles Telecoms report.

Utility Singles

Our Utility Singles reports enable you to request data for a single utility type. You can order Gas, Water & Sewerage, Electricity or Telecoms as an individual search. This is a cost–effective way to obtain relevant information if you only need to check the availability/position of a particular utility in order to plan a new development or make changes to an existing development. Supplied for areas of up to 25 hectares*, all available information is gathered, collated and supplied as a single report within 10 working days, with any outstanding information being delivered as soon as it is available.

*Telecom report with Vtesse is limited to a maximum radius of 250m.





















UTILITY REPORT CONTENT & INFORMATION

1 Purpose of Utilities Report

The Utilities Report is intended to be for project planning and feasibility only. It is not suitable to be used for construction or excavation purposes. The existence of utilities on the plans does not imply that they are suitable in size, capacity, type or location for the project purpose. The Utility Companies should be contacted directly for clarification in this regard.

2 Compilation of the Utilities Report

The Utilities Report is a compilation of Utility Company record plans. These are obtained via application to the Utility Companies following a geographic search to determine which Companies are in a given area. The data is provided by the Utility Companies in a variety of formats including faxed plans, pdf files, digital drawing files and paper drawings. They are all converted to pdf files for inclusion in the report. The quality of the plans therefore varies. A quality assured process is followed for each report. This requires that it is checked at different stages during the process before being subjected to a final assessment prior to issue.

3 Limitations and Accuracy of the data

Each Utility Company has its own disclaimer statement in respect of the information they provide. They do not guarantee or provide a warranty for the data. The Utility Company disclaimers should be referred to when considering the accuracy and completeness of the data. Generally the plans provided are for guidance only and are not guaranteed to be up to date or to be a complete record of the Utility Company plant in a given area.

Some Utility Companies only show main utilities. Therefore service pipes or cables may not be shown on the plans but they may be present on the site.

Some Utility Companies state that the utilities may deviate from the route and position shown on the plans.

Due to the time delay between installation of, or repair or upgrading of utilities and the subsequent updating of the Utility Companies plans, it should be noted that there could be utilities present that are not shown on the plans.

The user shall make further enquires and investigations to satisfy himself as to the adequacy of the plans and position of the utilities. The exact position of the utilities should be verified by the use of suitable detecting devices and safe digging practices in accordance with HS(G)47. Further advice on the location of the utilities should be requested from the owner.

4 Completeness

Whilst every effort is made to locate all Utility Companies in a given area, due to the sensitive or restrictive nature of certain sites, the existence of redundant utilities, the emergence of new companies and the combining of, takeover or sale of existing Companies, we cannot guarantee to provide details on all utilities in a given area.

5 Date

Due to the Utility Companies plans being regularly changed and updated, the Utility Report is only valid at the time of production.

6 Liability

For the reasons given in 1-5 above neither emapsite Ltd nor Technics Group Limited (trading name of Subtechnics Limited) can accept any liability for or offer any guarantees for the report or the content. No representation is made by either emapsite Ltd and/or Technics Group Limited as to the accuracy, completeness, sufficiency or otherwise of this report.

7 Copyright

The copyright of the Utilities Report remains with Technics Group Limited and may not be copied nor communicated using any method either in whole or in part without the prior written consent of Technics Group Limited.

8 Assignment

The Utility Report cannot be assigned to any other party without the prior written consent of Technics Group Limited.





















Terms and Conditions

The Terms and Conditions should be read in conjunction with the 'Report Content & Information' sheet. The content of the 'Report Content & Information' sheet forms part of the Terms and Conditions.

1. Disbursements

- 1.1. Several Utility Companies charge for either searching to determine if they have any plant or for providing plans. These charges are included in the cost of Utility Essentials, Utility Premium and Utility Fast-track Reports, and are not charged as extra. Utility Singles Reports do not include disbursement charges and these will be charged as extra to the client at cost. The client will be made aware of any applicable charges prior to finalisation of purchase.
- 1.2. The Utility Companies that make a charge or the charges themselves may be changed or updated without notification to the client.

2. Turnaround times

- 2.1. Whilst every effort is made to produce the reports as quickly as possible we are reliant on the Utility Companies to provide us with the plans and/or data. Depending on the product purchased, generally reports are completed within approximately 5 to 15 working days.
- 2.2. No guarantees can be made regarding the time taken to complete the report.

Limitation of Liability

- 3.1 Technics Group Ltd (trading name of Subtechnics Limited) and/or emapsite Ltd will make all reasonable endeavors to provide the Utility Report within the stated time period and shall not be liable for any delay arising because of any act, omission or delay of any Utility Company.
- 3.2 The Utility Companies have no liability to Technics Group Ltd and/or emapsite Ltd in relation to the provision of information, plans and/or data or the omission of or to provide such information, plans or data. Therefore Technics Group Ltd and/or emapsite Ltd shall have no liability to a Client for the information, plans and data contained in a Utilities Report.
- 3.3 Technics Group Ltd and/or emapsite Ltd shall have no liability in relation to any Utilities Report for loss or damage arising in relation to loss of profits, loss of business, loss of use, costs, damages, charges or expenses.

4. Cancellation Policy

4.1. We are unable to cancel the order once finalised.

Force Majeure

Technics Group Ltd and/or emapsite Ltd will have no liability to the Client if it is prevented from or delayed in performing its obligations in connection with producing the Utilities Report by any act, event, omission, accident or incident beyond its reasonable control. These include but are not limited to:- any form of industrial dispute, strike or lock-out, breakdown or failure of a utility service or transport network, act of God, war, riot, civil commotion, malicious damage, accident, incident, breakdown of plant, machinery or electronic system, fire or flood.

Governing Law

The Governing Law and Jurisdiction of these Terms and Conditions, any Contract or Agreement are governed by and construed in accordance with the laws of England and Wales. The courts of England and Wales shall have non-exclusive jurisdiction to settle any dispute or claim that arises out of or in connection with these Terms and Conditions, any Contract or Agreement.











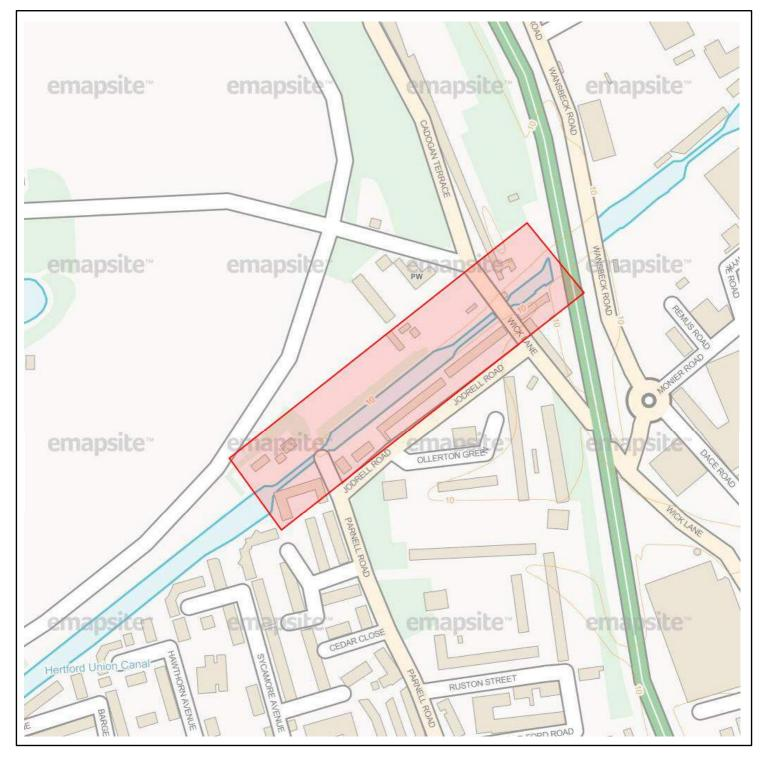






Our Ref GRS00347/GS-1953602

Grid Reference OSGB: 536905.000,184116.200



© Crown copyright, All rights reserved 2010. License number 0100031673

Produced by the Ordnance Survey National Geographic Database and incorporating surveyed revision available at the date of production.

Reproduction in whole or in part is prohibited without the prior permission of Ordnance Survey.

The representation of a road, track or path is no evidence of a right of way.

The representation of features as lines is no evidence of a property boundary.

Utility Company Underground Services Results Schedule

Your Ref 1953602

Our Ref: EMS00347

Address: Growing Concerns Garden Centre, 2 Wick Lane

Grid Reference: 536905.000,184116.200

Post code: E3 2NA

Author: Stephen Sawyer

Search Date: 11/03/2015

Utility Company	Responses	Outcome	
Electricity			
UK Power Networks	31	Affected	
National Grid UK	8	Affected	
Gas			
National Grid UK	11	Affected	
Telecoms/Cable			
ВТ	1	Affected	
Water and Sewers			
Thames Water	1	Affected	





Electricity



















Mr. Stephen Sawyer Technics Group Technics House Merrow Business Centre Merrow Lane Guildford GU4 7WA

> Our Ref: 2015/2181896 Your Ref: GRS00347

> > 12/03/2015

Dear Sir/Madam

GROWING CONCERNS GARDEN CENTRE 2, WICK LANE, LONDON, E3 2NA

Thank you for your letter of 11/03/2015 in which you asked if there are any electric lines and/or electrical plant belonging to UK Power Networks (LPN) plc ("UK Power Networks") within land referred to by your enquiry. Unfortunately I have not been able to determine the specific site to which your enquiry relates. I have thus provided records for the land to which I believe your enquiry may refer. If the records provided do not relate to the land to which you had intended to refer please resubmit your enquiry, showing the relevant land edged red on a plan which clearly shows the entirety of the land for which you require copies of our records. It will help me to identify the land to which your enquiry relates if you could also provide me with a copy or page from an A to Z map, showing both the land itself and the area in which it is located.

Subject to the above, I enclose a copy of UK Power Networks record of its electric lines and/or electrical plant at the site. If the records provided do not relate to the land to which you had intended to refer please resubmit your enquiry.

This information is made available to you on the terms set out below.

1. UK Power Networks does not warrant that the information provided to you is correct. You rely upon it at your own risk.

- 2. UK Power Networks does not exclude or limit its liability if it causes the death of any person or causes personal injury to a person where such death or personal injury is caused by its negligence.
- 3. Subject to paragraph 2 UK Power Networks has no liability to you in contract, in tort (including negligence), for breach of statutory duty or otherwise how for any loss, damage, costs, claims, demands, or expenses that you or any third party may suffer or incur as a result of using the information provided whether for physical damage to property or for any economic loss (including without limitation loss of profit, loss of opportunity, loss of savings, loss of goodwill, loss of business, loss of use) or any special or consequential loss or damage whatsoever.
- 4. The information about UK Power Networks electrical plant and/or electric lines provided to you belongs to and remains the property of UK Power Networks. You must not alter it in any respect.
- 5. The information provided to you about the electrical plant and/or electric lines depicted on the plans may <u>NOT</u> be a complete record of such apparatus belonging to UK Power Networks. The information provided relates to electric lines and/or electrical plant belonging to UK Power Networks that it believes to be present but the plans are NOT definitive: other

electric lines and/or electrical plant may be present and that may or may not belong to UK Power Networks.

- 6. Other apparatus not belonging to UK Power Networks is not shown on the plan. It is your responsibility to make your own enquiries elsewhere to discover whether apparatus belonging to others is present. It would be prudent to assume that other apparatus is present.
- 7. You are responsible for ensuring that the information made available to you is passed to those acting on your behalf and that all such persons are made aware of the contents of this letter.
- 8. Because the information provided to you may **NOT** be accurate, you are recommended to ascertain the presence of UK Power Networks electric lines and/or electrical plant by the digging of trial holes. **Trial holes should be dug by hand only**.

Excavations must be carried out in line with the Health and Safety Executive guidance document HSG 47. We will not undertake this work. A copy of HSG 47 can be obtained from the Health an Safety Executives website.

All electric lines discovered must be considered LIVE and DANGEROUS at all times and must not be cut, resited, suspended, bent or interfered with unless specially authorised by UK Power Networks.

The electric line and electrical plant belonging to UK Power Networks remains so even when made dead and abandoned and any such electric line and/or electrical plant exposed shall be reported to UK Power Networks.

Where your works are likely to affect our electric lines and/or electrical plant an estimate of the price of any protective /diversionary works can be prepared by UK Power Networks Branch at Metropolitan House, Darkes Lane, Potters Bar, Herts., EN6 1AG, telephone no. 0845 2340040

Any work near to any overhead electric lines must be carried out by you in accordance with the Health and Safety Executive guidance document GS6 and the Electricity at Work Regulations.

The GS6 Recommendations may be purchased from HSE Books or downloaded from the Energy Networks Association's website.

If given a reasonable period of prior notice UK Power Networks will attend on site without charge to advise how and where "goal posts" should be erected. If you wish to avail yourself of this service, in the first instance please telephone: 0845 6014516 between 08:30 and 17:00 Monday to Friday, Public and bank holidays excepted.

- 10. You are responsible for the security of the information provided to you. It must not be given, sold or made available upon payment of a fee to a third party.
- 11. If in carrying out work on land in, on, under or over which is installed an electric line and/or electrical plant that belongs to UK Power Networks you and/or anyone working on your behalf damages (however slightly) that apparatus you must inform immediately UK Power Networks by telephone at the number below providing:
 - your name, address and telephone number; and
 - the date, time and place at which such damage was caused; and

- a description of the electric line and/or electrical plant to which damage was caused; and
- the name of the person whom it appears to you is responsible for that damage; and
- the nature of the damage

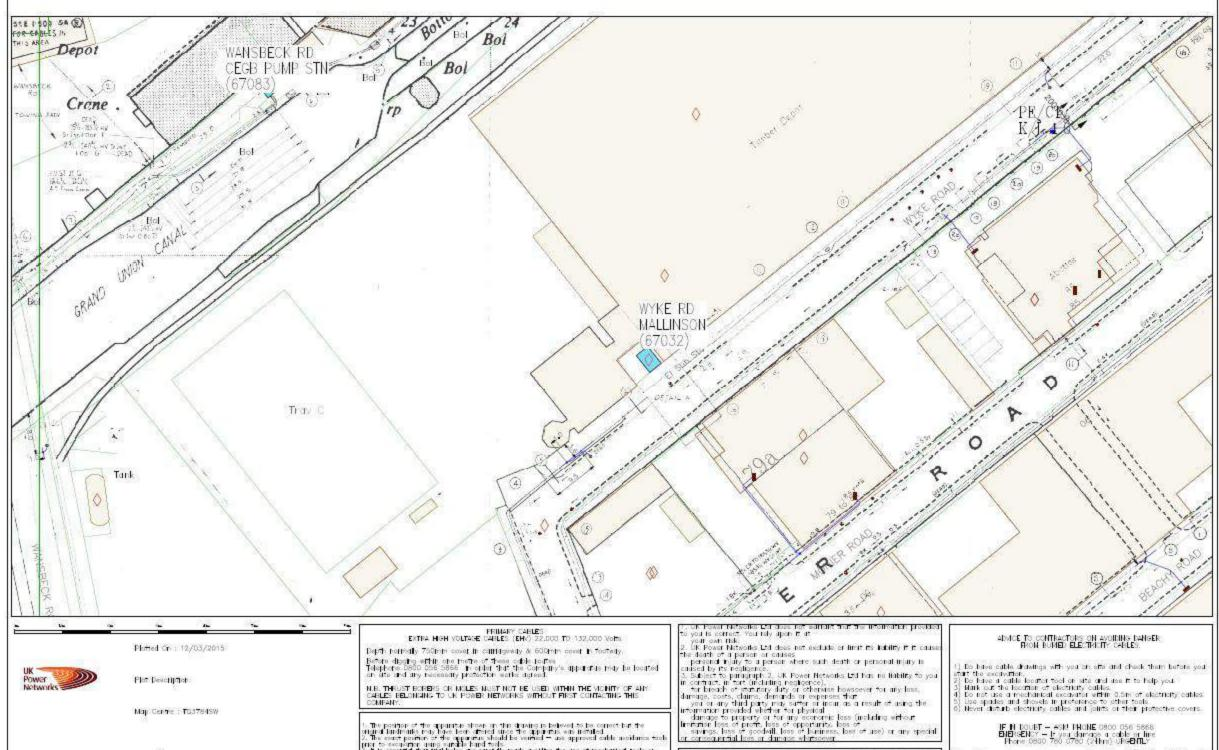
Telephone 0800 780078 (24 Hours).

12. The expression "UK Power Networks" includes UK Power Networks (EPN) plc, UK Power Networks (LPN) plc, UK Power Networks (SEPN) plc, UK Power Networks and any of their successors and predecessors in title.

IF YOU DO **NOT** ACCEPT AND/OR $\underline{\text{DO NOT}}$ UNDERSTAND THE TERMS OF USE SET OUT IN PARAGRAPHS 1 TO 12 INCLUSIVE ABOVE YOU MUST NOT USE THE PLANS AND RETURN THEM TO ME.

I would remind you that work adjacent to electric lines and/or electrical plant represents a serious risk to health and safety and as such should feature amongst the items you have assessed in your workplace risk assessment and method statement.

I shall be pleased to supply you with further assistance if you require it.





Flot Description

Map Centre : T0,1784SW



For death r the containing plans over the r - r

Before digging within one metre of these cable to thes Telephone 2000 056 3856 in order that the Company's apparatus may be located an atte and any necessarity protection earlier agreed.

N.B. THRUST BORBES OR MOLES NUST NOT BE USED WITHIN THE VICINITY OF AIMCAULES RELONGING TO UK POWER NETWORKS WITHOUT PIKST CONTACTING THIS COMPANY.

1. The position of the apparatus shown on this drawing is believed to be correct but the original landmarks may have been chered since the apparatus will installed.
2. The costs perimen of the apparatus should be verified—use approved cable architecture to decoration using equally hard tools.
3. It is executively using equally hard tools.
5. It is executively the fail tools are consistent made architecture for mechanical tools or the construction of the construction of the decoration.
6. It must be assumed that there is a covere cable rate each property, large column and street sure etc.

ugr, etc. 3. All stables most be treated as being like unless preved otherwise by UK Power Networks. 5. The information provided most be upon to all people verking near UK Power Networks' plant k equipment. Do not use plans more than 3 months after the issue date for excavation

to state.

7. Please by aware that electric coblectives belonging to other carrier of licensed electricity distribution systems may be present and in it your responsibility to identity their location.

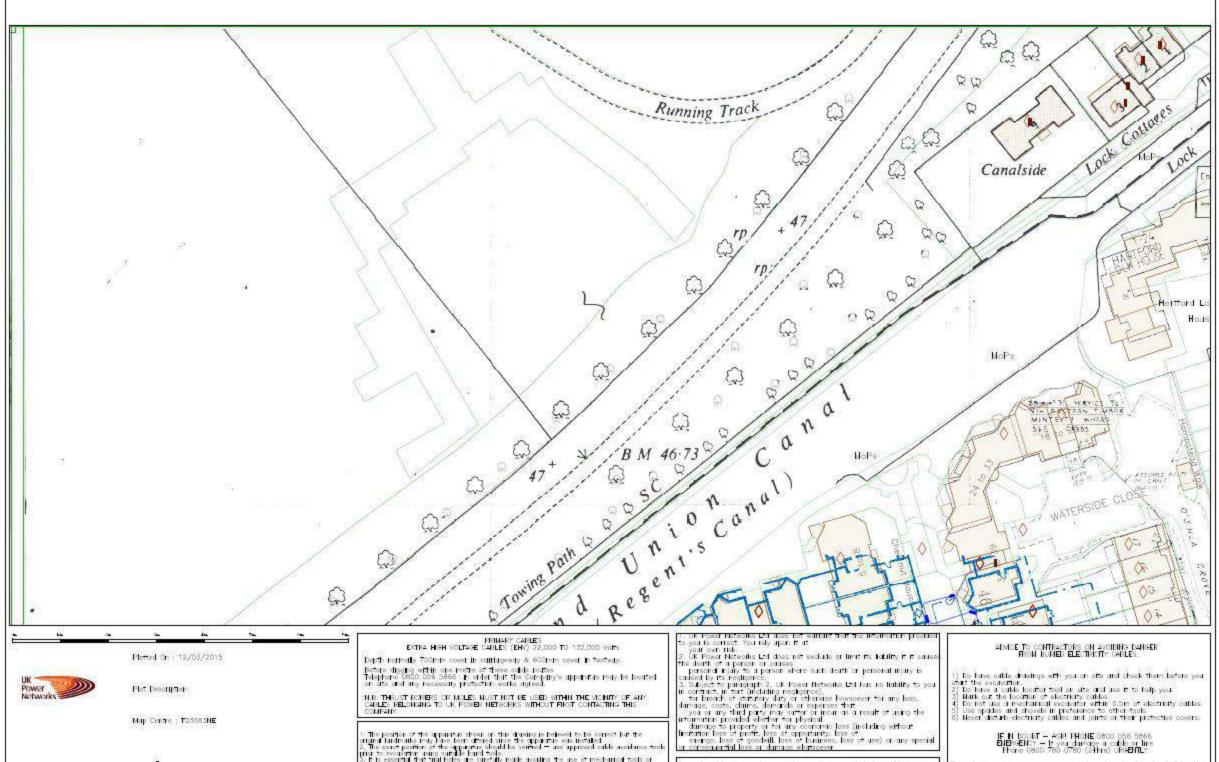
Reproduced by permission of Ordrance Survey on behalf of MMSO. (c) Crown cappingly and distribute high 2015. All rights reserved Ordrance Survey Bosnes number 100019925. Days has been added to the Ordrance Survey base map; all proprietary noths in such additional data are and shall remain the acquaint property of (c) Eastern Power Networks place London Power Networks place at being a destination licensee under section 5(1)(c) of the Eastering Yet 1000 for the relevant distribution services area as that them is defined in such licensees added to the property of the pro

- | Do have cable distrings with you are sits and check their before you must the excelerate.
 | Do have a cable location tool on sits and also it to help you.
 | Mark our the location of electricity cables.
 | Do not use a reschanged excelutor within 0.5m of electricity cables.
 | Do not use a reschanged excelutor within 0.5m of electricity cables.
 | Disc spaces and showed in preference to other tools.
 | Rever disturb electricity cables and joints on their protective covers.

IF N DOUBT - WORL PHONE 0800 056 5868 BJERGENCY - It you damage a cable of line Phone 0800 780 0780 (24hrs) URGENTLY

These basic safety precaptions are explained in detail in the MSE booflet HS(9)47 — Aceting Danger from Underground Services, a copy of which may be obtained from your supervisor or HMSO.

Please be aware that electric lines belonging to offer owners of iconsed electricity distribution systems may be present and it is your responsibility to identify their location.





Map Centre: T03663NE



For death of the problem place over to the problem in the problem of the problem

N.B. THIUST BORBES OR MOLES NUST NOT BE USED WITHIN THE WONTY OF ANY CARLES BELONGING TO UK FOWER NETWORKS WITHOUT FIRST CONTACTING THIS COMPANY.

1. The position of the apparatus above on this drawing is believed to be correct for the critical landmarks may have been offered since the apparatus was installed.

2. The secure position of the comparatus should be retired — and appreciable abbit accidence tools give to except in a single sandab land tools.

3. It is essential that mail fools are carefully made anothing the use of mechanical tools or positions that contribute of a disclosurable heart-described.

4. It must be assumed that there is a service cable into each property, large column and street signs etc.

(B). CC. All cabbies reads he treated as buffig the unless proved otherwise by DK Power Markerto. The inframerion provided plans have the given to all people working your UK Power Markerton plans equipment of the other stars the control of executions.

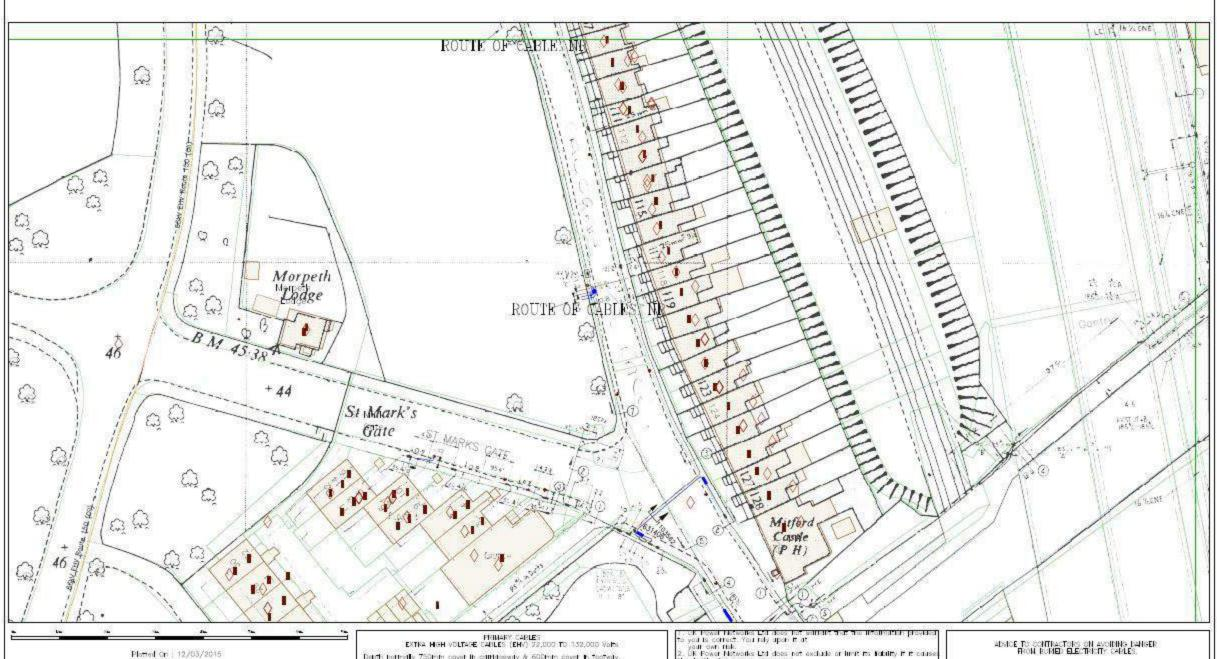
pulposes.
7. Pleans he aware that electric culting/less belonging to other carrier of historical electricity distribution systems may be present and it to your responsibility to identify their location.

Reproduced by permission of Ordinance Survey on behalf of HMSO. (c) Croom capyingly, and database light 2015. All rights reserved, Ordinance Survey Bases or number 100019626. Data has been added to the Ordinance Survey bases may, all proprietary inglies in such additional data are and shall remain the exclusive property of (c) Eastern Power Hetworks ple or Landon Power Hetworks ple such being a destribution licensee under section 5(1)(c) of the Electricity Act 1969 for the relevant distribution services area as that topin a desired in such licensees distribution licensee. All lights in such data beserved.

IF N BOURT - ASK! PHONE 0600 056 5666 BUBINEENCY - If you durrage a cable of line Phone 0600 760 0760 (24hrs) UNSBITLY

These basic safety precarriers are explained in detail in the HSE booklet. HS(G)47 — Avoiding Danger from Underground Services, a copy of which may be obtained from your supervisor or HMSO.

Heave be aware that electric lines belonging to other owners of iconsed electricity distribution systems may be present and it is your responsibility to identify their location.





Plot Description

Map Centre : T036845E



For death of the probability plane of the m -

Depth normally 750mm cover in califogundy & 600mm cover in footway.

Before dispins within the metre of these cable toutes. Telephone 0800 055 5956 in order that the Company's apparatus may be located on also and any recessary protection eaths agreed.

N.B. THRUST BORERS OR MOLES MUST NOT BE USED WITHIN THE VICINITY OF ANY CHALES BELONGING TO UK POWER NETWORKS WITHOUT FIRST CONTACTING THIS COMPANY.

13. The position of the apparatus shown on this drawing is believed to be correct but the original fundaments may have been offered since the apparatus was invalided.

2. The court position of the apparatus absolubles consider the approximation of the apparatus absolutes which provides according using surplied build visible provides according to the approximate build visible provides according to the control of the approximation of the approximat

All cabbs round be treated as being live unless proved otherwise by UK Power Materials. The information provided must be great to all people caring near UK Power Hetworks plant gappeners. Do not use plants have only an empire offer the size date for excluding

p.1) resident. 7. Please by severe that electric cultur/first belonging to other userers of bossed electricity distribution systems may be present and it is your responsibility to identify their location.

the death of a person or causes personal injury to a person where such death or personal injury is

personal injuly to a person where such death or personal injuly is caused by its nealigence.

3. Subject to paragraph 2. UK Power Retworks Ltd has no liability to you in contract, in fact (including nealigence), the breach of statutory daty of otherwise howsoever for any loss, darries, demands or expenses that you or any third party may suffer or incur as a result of using the information provided whether for physical damage to property or for any economic loss (including without limitation loss of profit, loss of opportunity, loss of use) or any special or consequential loss or damage whatsoever.

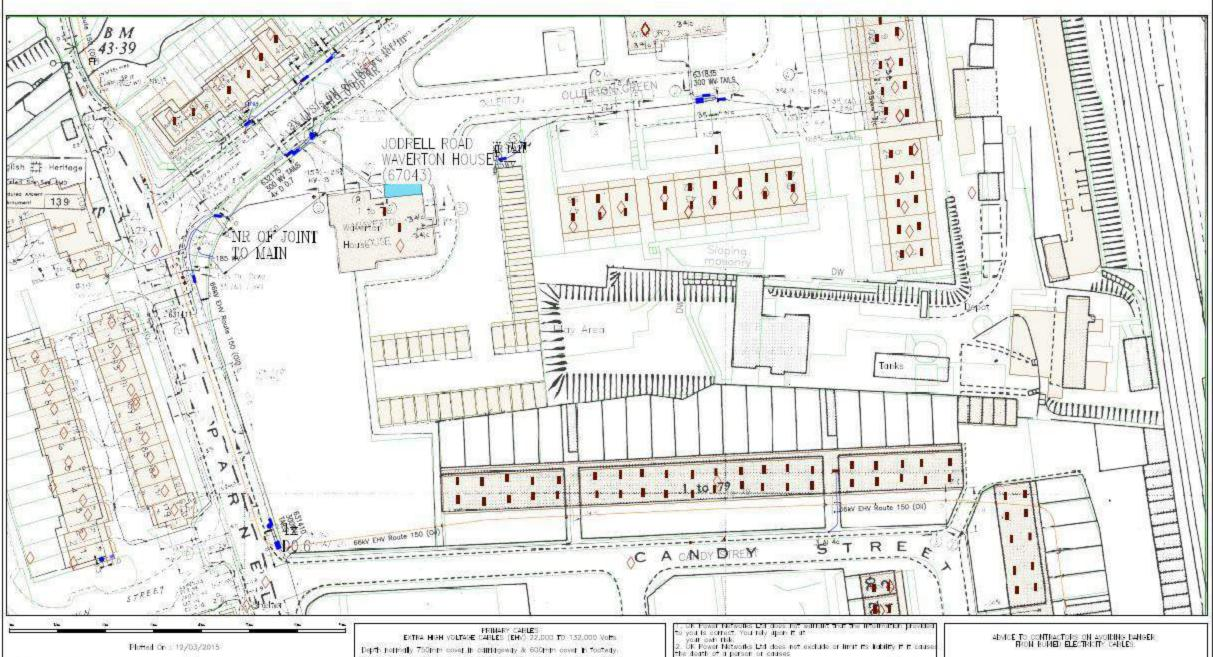
Reproduced by permission of Ordrance Survey on behalt of HMSO. (c) Crown cappinght and database right 2015. All rights reserved, Ordrance Survey Licence number 10001662s. Database been added to the Ordrance Survey has map: all proprietary rights in such additional data are and shall remain the sectuaire property of (c) Eastern Power Networks pile or Landon Power Networks pile or behalf a destination between added to the section of the pile of the part of the pile of the

- 1) Do have cable drawings with year on and check their before year chart the excitoment.
 2) Do have a cable location tool on site and use it to help you.
 3) Burk out the location of electricity cables.
 4) Do not use a reachanced excitation of the following cables.
 5) Use spaces and chartest in protections or other tools.
 6) Never disturb electricity cables and joints or their protective covers.

IF N DOUBT - ASK! PHONE GGO 056 5666 BJERGENCY - If you during a cable or line Phone 0800 780 0780 (24brs) URGENTLY

These basic safety precarriens are explained in detail in the HSE bootlet. HS(4)47 — Assiding Danger from Underground Services, a copy of which roup be obtained from your supervisor of HHSO.

Please be aware that electric fires belonging to other owners of licensed electricity distribution systems may be present and it is your responsibility to identify their location.



Power:

Plot Description

Map Centre : T03683NE

For death r the containing plans over the Lipschitz depth of the contribution of the Lipschitz depth and $L_{\rm cont}$ depth of the contribution of the Lipschitz depth of the Lipsch

Depth nationally 750mm cover in californium & 600mm cover in footway.

Before algoring entire one metre of these cathe tectres.

Telephone 8800 056 9866 in order that the Company's apparatus may be located on also and any recessoring protection earlier agreed.

N.B. THRUST BORERS OR MOLES NUST NOT BE USED WITHIN THE WONITY OF AIM CHALES RELIGIOUS TO UK POWER NETWORKS WITHOUT PIKST CONTACTING THIS ORDERATE.

1. The position of the apparatus allows on the drawing is believed to be correct but the original fundamilia may have been offered since the apparatus was installed.
2. The sector position of the apparatus should be vermed — as a provided cable around sector prior to escapation gains carefully fund type.
The exact position of surface hand type.
I note the other best fundamental type.
1, it must be exact best for it is a service cable its each property, large estumn and street survival.

ng, etc.
All ables note he treated as being like unless preved otherwise by all Power Metworks.
Be interpreted provided must be given to all people varing rear all Power Networks plants, equipment. Do not use plane more than 3 months after the basic date for excavation.

(All positions).

7. Pleans by aware that electric cubles/first belonging to other camers of licensed electricity distribution systems may be present and it is your responsibility to identity their location.

2. UK Power Nationals Ltd does not exclude or limit to liability if it caused the death of a person of causes personal injury to a person where such death or personal injury to caused by its realization.

3. Subject to purigraph 2. UK Power Networks Ltd has no liability to you in contract, in text (including realization). The breach or estimately day or otherwise however for any loss, during contract, and any third party may earlier or instances a result of using the internation provided whether for physical damage to property of for any economic loss (including without limitation loss of proms loss of opportunity, loss of use) or any special or corresponding the any damage of proms loss of physicals.

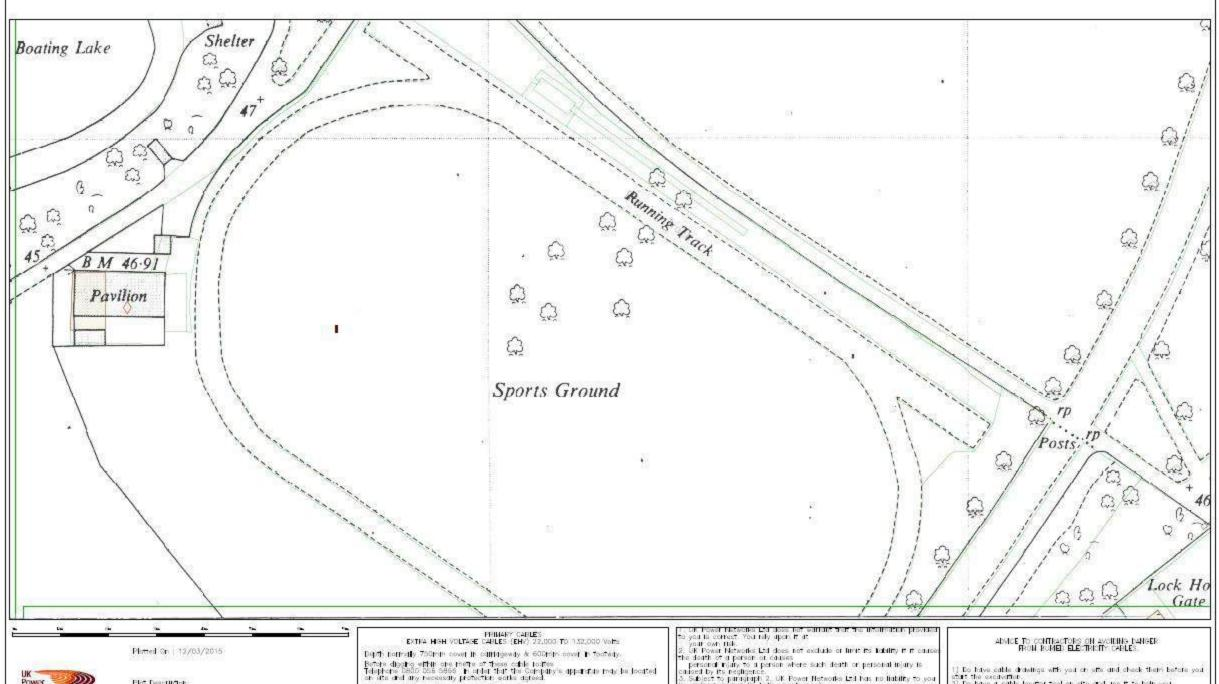
Reproduced by permission of Ordrance Survey on behalf of MMSO. (c) Crown cappingly and dambase hight 2015. All rights reserved Ordrance Survey Licence rumber 100019626. Dave has been added to the Ordrance Survey base map, all proprietary notice in such additional data are and shall remain the suchusive property of (c) Eastern Power Networks pla or London Power Networks pla or behalf a debring a destination licensee under section 5(1)(c) at the Electricity Act 1989 for the relevant distribution services area as that form is destined in such licensee's distribution licensee. All lights in such 44th reserved.

- | Do have cable drawings with you are sits and check their before you that the excitomet.
 | Do have a cable location tool or sits and use it to help you.
 | Mark out the location of electricity callies.
 | Do not use a rescharical excitator within 0.5m of electricity cables.
 | Do not use a rescharical excitator within 0.5m of electricity cables.
 | Disc spaces and showled in protections to other tools.
 | Never disturb electricity cables and joints on their protective covers.

IF N DOUBT - WOLF PHONE 0800 056 5868 BIBNSENCY - If you durrage a cable or line Phone 0800 780 0780 (24hrs) URSBITLY

These basic safety precaptions are explained in detail in the MSE bootlet HS(4)47 — Aveiding Danger from Underground Services, a sopy of which may be obtained from your supervisor at HMSO.

Please be greate that electric lines belonging to other corners of iconsed electricity distribution systems may be present and it is your responsibility to identify their location.





Plot Description

Map Centre : T036849E



For details of the particles plane may be the probability of the prob

N.B. THRUST BORERS OR MOLES NUST NOT BE USED WITHIN THE WONTY OF ANY CARLES RELONGING TO UK POWER NETWORKS WITHOUT FIRST CONTACTING THIS COMPANY.

1. The position of the apparatus above on this directing is believed to be correct but the original landmarks may have been offered since the apparatus was iterated as the interpret of the apparatus absold be seemed—as a approved cable accidence tools prior to according using supported build work to be approved only a market and work to be a construction of the first believe as the second of the field below to be above the proof to do not recommend to be at the first bear destinated.
1. It must be assumed that flows in a territor cable into each property, lamp column and street cases.

grounds. All cabbies trains he stressed as being like unless proved otherwise by UK Power Networks. The information provided must be great to all people verting near UK Power Hetworks plant gapingment. Do not use plants more than 3 months after the losse date for exclusions.

pulposes.
7. Plants be aware that district calling/from belonging to other carriers of learned electricity details into systems may be present and re is your responsibility to identify their location.

personal injuly to a person where such death or personal injury is caused by its nealigence.

3. Subject to paragraph 2. UK Power Retworks Ltd has no liability to you in contract, in tort (including nealigence), the breach of standard subject of otherwise howsoever for any loss, during, demands or expenses that you or any third party and yether or incur as a result of using the information provided whether for physical damage to properly or for any economic loss (including without lamination loss of profit, loss of opportunity, loss of surings, less of good-all, loss of homeres, loss of use) or any special or consequential loss or durings whethere.

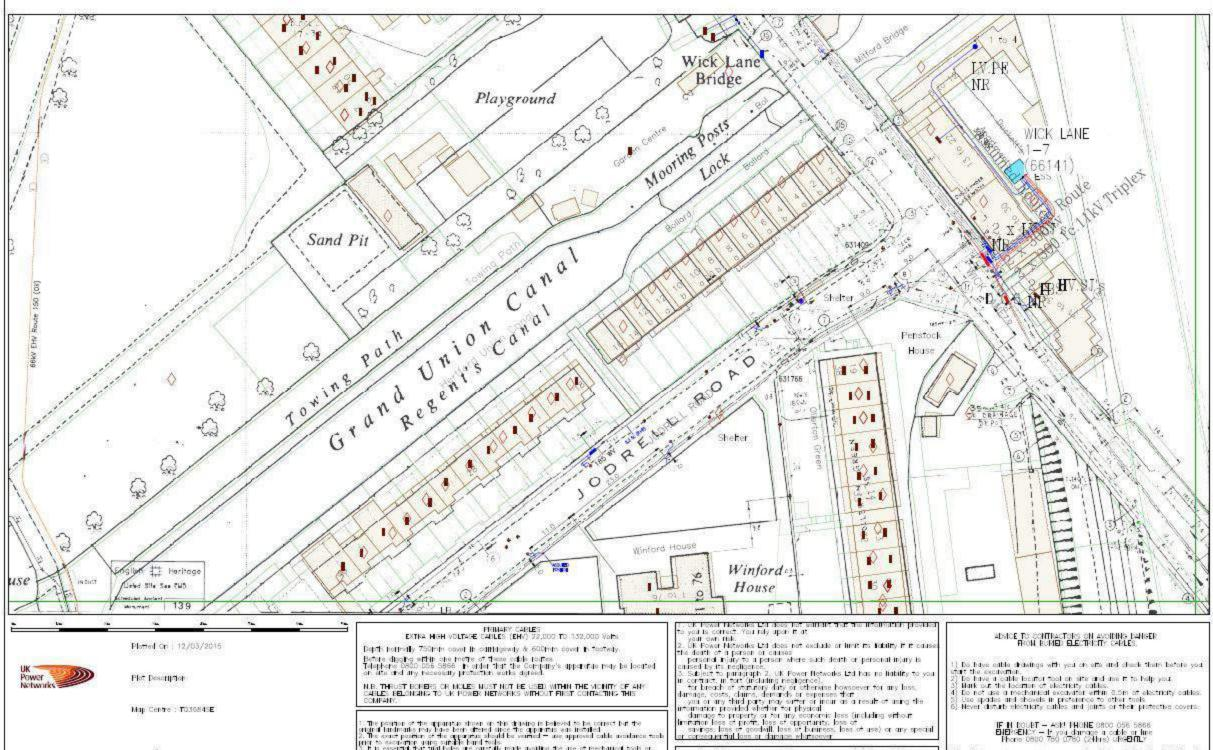
Reproduced by permission of Ordrance Survey on behalf of HMSO. (c) Green cappingly and database right 2015. All rights reserved. Ordrance Survey Become number. 1800/5626. Data has been added to the Ordrance Survey been rap; all proprietary rights in such additional data are and shall remain the sectuains property of (c) Eastern Power Networks pla or Landon Power Networks pla ord being a destruction for the Eastern power of the Power Networks pla ord being a destruction for the Eastern Power Networks are seen as that form is destribed in such the relevant distribution appropries are as that form is desired in such flownesses a distribution like too. All lights in such data reserved.

- 1) Do have cable drawings with you or sits and check their before you start the excavarion.
 2) Do-have a cable location tool on sits and use it to help you.
 3) Mark our the location of electricity cables.
 4) Do not use a mechanical excavator within 0.5m of electricity cables.
 5) Use spaces and showled in prathamnor to other teels.
 6) Never disturb electricity cables and joints on their protective covers.

IF N DOUBT - ASK! PHONE 0800 056 5868 BIENCENCY - IF you durings a cable or line Phone 0800 780 0780 (24hrs) UNSBALLY

These basic safety precarriens are explained in detail in the HSE booklet. HSG)47 — Avoiding Danger train Underground Services, a copy of which may be obtained from your supervisor or HMSO.

Please be aware that electric lines belonging to other corners of idensed electricity distribution systems may be present and it is your responsibility to identify their location.





Plot Description

Map Centre : T036845E



For death of the periodic place of the Σ , and the Σ -continued from the Σ -periodic scale of the second continued of t

Depth formally 750mm cover in callingeway & 600mm cover in factivity

Before diggind within the metre of these colobs rathers. Telephone 0,800,055,5956, in order that the Company's apparatus may be located on ato and any recessary protection earlies agreed.

N.B. THRUST BORIERS OR MOLES MOST NOT HE USED WITHIN THE WORNING OF ANY CARLES FELONGING TO UK POWER NETWORKS WITHOUT FIRST CONTACTING THIS COMPANY.

1. The position of the apparatus shown on this drawing is believed to be correct but the original landmarks may have been discreted since the apparatus was installed to the apparatus should be seemed — as a pure will call a unablacts tools part to except any using suitable hard tools. At it is except that the believe or contribute the apparatus of the size of prechateout tools or the second for this believe or contribute these arounds destinated to be a contributed tools. At it must be assumed that there is a service calle are each property, lamp column and street size of the property.

upri ett. 5. His priestribis mant he treated as being like unless proved atherwise by UK Fover Harverks. 5. The information provided mant be given to all people verting islan VK Fover Herverks plant 8. equipment. Do not use plans more than 3 months after the issue date for excitation.

to store.

7. Please by aware that electric cultur/firm belonging to other unions of bornead electricity distribution systems may be present and it is your responsibility to identity their location.

Reproduced by permission of Ordrance Survey on behalt of HMSC (c) Crown capacity and database right 2015. All rights reserved, Ordrance Survey, Decree number 100019626, Data has been added to the Ordrance Survey, been registed proprietary ingles in each additional data are and shall remain the exclusive property of (c) Eastern Power Metworks plat or Landon Power Metworks plat or behalf a distribution increase under section 5(1Xc) of the Electricity Act 1985 for the relevant definitions survives area as that term is defined in such licensees a distribution Bestica. All Hights III such data tesselved.

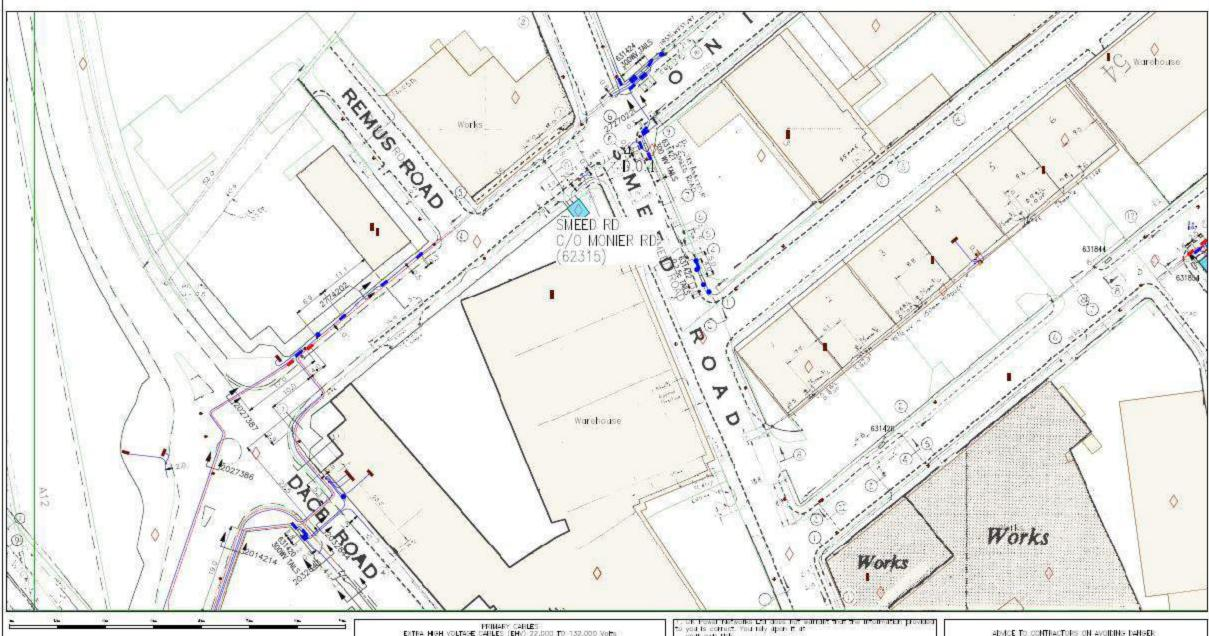
- Do have cable drawings with you on site and check their before you

- Do Intyle abble artantings with year on sith and check theirs before year that the excellentian.
 Do Intive a cable location tool on after and use it to help your.
 Hark out the location of electricity cables.
 Do not use a reschanical excellent within 3.5m at electricity cables.
 Do not use a reschanical excellent within 4.5m at electricity cables.
 Dos opades and checkeds in protestero to deliver tools.
 Hever disturb electricity cables and joints or their protestive covers-

IF N DOUBT — ASK! PHONE 0800 056 5866 BIENCENCY — If you damage a cable or line Phone 0800 780 0780 (24hrs) UNADITLY

These basic safety precartions are explained in detail in the MSE bootlet. MS(G)47 — Avoiding Dunger from Underground Services, a copy of which rous be obtained from your supervisor or MMSO.

Please be aware that electric fires helonging to other owners of licensed electricity distribution systems may be present and it is your responsibility to identify their location.



Plotted On : 12/03/2015



Plot Description

Map Centre : T0,1784SW



For dealt, in the carbody, place near x_i , the suppose the conjugate of the constraint x_i and x_i are also as x_i and x_i and x_i are also as x_i and x_i are also as x_i and x_i and x_i are also as x_i and x_i are also as x_i and x_i and x_i are also as x_i and x_i and x_i are also as x_i and x_i and x_i are also as x_i and x_i and x_i are also as x_i and x_i are also as x_i and x_i and x_i are also as x_i and x_i are also as x_i and x_i and x_i are also as x_i and x_i are also as x_i and x_i and x_i are also as x_i and and x_i are also as x_i and x_i are also as x_i and x_i

FRIMARY CARLES

EXTRA HIGH VOLTAGE CARLES (EHV) 22,000 TO 132,000 Voltage

Depth normally 750mm cover in carriagoway & 600mm cover in footway.

Before digging within one memo of these coble to thes Telephone 2000 056 3856 in order that the Company's apparatus may be located an also and any necessary protection earlier agreed.

N.B. THRUST BORBES OR MOLES NUST NOT BE USED WITHIN THE VICINITY OF AIMCAULES RELONGING TO UK POWER NETWORKS WITHOUT PIKST CONTACTING THIS COMPANY.

1. The position of the apparatus shown on this drawing is believed to be correct but the original landmarks may have been chered since the apparatus will installed.
2. The costs perimen of the apparatus should be verified—use approved cable architecture to decoration using equally hard tools.
3. It is executively using equally hard tools.
5. It is executively the fail tools are consistent made architecture for mechanical tools or the construction of the construction of the decoration.
6. It must be assumed that there is a covere cable rate each property, large column and street sure etc.

ugr, etc. 3. All stables most be treated as being like unless preved otherwise by UK Power Networks. 5. The information provided most be upon to all people verking near UK Power Networks' plant k equipment. Do not use plans more than 3 months after the issue date for excavation

A Place.

7. Please by aware that electric cubles/firsts belonging to other carries of licensed electricity distribution systems may be present and it is your responsibility to identity their location.

your earn table.

2. UK Power Networks Ltd close not exclude or timet to liability if it causes the death of a person of causes, personal injury to a person where such death or personal injury is caused by its neighbornes.

3. Subject to pursuinaph 2. UK Power Networks Ltd has no liability to you in contract, in tot (including neighborne), for breach of statutiony duty or otherwise howovever for any loss, damage, costs, claims, demands on expenses that you are any third party may safter or incur as a result of using the information provided whether for physical damage to property or for any economic loss (including without Immembri loss of profes loss of opportunity, loss of savings, loss of goodedil, loss of opportunity, loss of use) or any special or consequential loss or changes whethered. your own risk. UK Power Natworks Ltd does not exclude at limit its tability if it cause

Reproduced by permission of Ordrance Survey on behalf of MMSO. (c) Crown cappingly and distribute high 2015. All rights reserved Ordrance Survey Bosnes number 100019925. Days has been added to the Ordrance Survey base map; all proprietary noths in such additional data are and shall remain the acquaint property of (c) Eastern Power Networks place London Power Networks place at being a destination licensee under section 5(1)(c) of the Eastering Yet 1000 for the relevant distribution services area as that them is defined in such licensees added to the property of the pro

ADMICE TO CONTRACTORS ON AVOIDING DANGER FROM BUMED ELECTRICITY CABLES.

- 1) Be have cable charatings with you are sits and check their before you start the excelvation.
 2) Be have a cable location tool or sits and use it to help you.
 3) Mark out the location of electricity cables.
 4) Be not use a reschancial excelutor within 3.5m of electricity cables.
 5) Isse spaces and showeds in preference to other tools.
 6) Never disturb electricity cables and joints or their protective covers.
- - - IF N DOUBT WORL PHONE 0800 056 5868 BJERGENCY It you damage a cable of line Phone 0800 780 0780 (24hrs) URGENTLY

These basic safety precaptions are explained in detail in the MSE booflet HS(9)47 — Aceting Danger from Underground Services, a copy of which may be obtained from your supervisor or HMSO.

Please be aware that electric lines belonging to offer owners of iconsed electricity distribution systems may be present and it is your responsibility to identify their location.



NetWork Records NetMAP Symbols Booklet - London

This symbol booklet is intended as a general guide only - some local variations of these symbols may be found.

Version 1.2
Released October 2010

Index:-

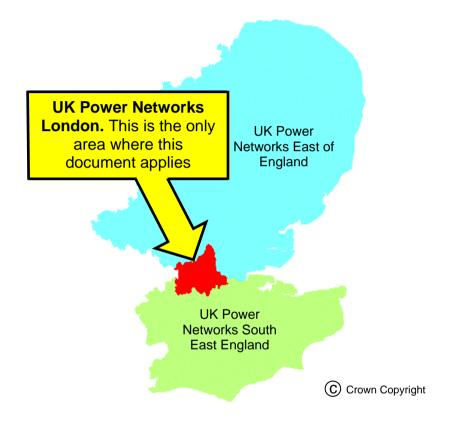
Page no:	Contents:
1	Guidance notes.
2	The area covered by this guide.
3	Scenery.
4	Scenery (UK Power Networks use only-boxed red)
7	Primary distribution cables (EHV).
8	Secondary distribution cables (LV/HV).
9	Cable terminology.
10	Cable size abbreviations.
11	Cable ducts.
12	Other NetMAP symbols.
15	Services.
17	Symbols used in cross sections.
19	Abbreviations used in cross sections.
20	Typical plan and cross section representations:
	All areas: NetMAP/vector.
	All areas: composite raster style 1. Ex-Western area and Holborn: main and ways.
	The City of London: single line.
	Finsbury and Shoreditch: multi-single line style 1. Ex-North Eastern area: HV/LV.
	Ex-North Eastern area: multi-single line style 2.
	Ex-North Eastern area: composite raster style 2.
23	Regional NetMAP anomalies - general overview.
24	Region 1: ex-Western area.
25	Region 2: ex-Northern area.
27	Region 3: ex-North eastern area.
29	Region 4: ex-South Eastern area.
30	Region 5: ex Southern area.

Guidance notes.

- The position of apparatus shown on NetMAP is believed to be correct, but the original landmarks may have altered since the apparatus was installed.
- It must be assumed that there is at least one service to each property, lamp column, street sign etc. A separate record may be available.
- When excavations are to be carried out near Extra High Voltage (EHV) cables, further details must be obtained before commencement of work.
- Third party cables are not usually shown.
- When two or more maps are supplied for the same area, the maps must be read in conjunction with each other and with this symbol booklet.
- All LV cables are assumed to be 4 core, and all HV cables assumed to be 3 core unless otherwise stated.
- All Imperial cable sizes are assumed to be copper and all metric cable sizes are assumed to be aluminium – unless otherwise stated.



The area covered by this guide:



Please see the anomalies map at the end of this safety booklet for greater map area detail, and a breakdown of the more significant anomalies within the London area.

	Scenery	
NetMAP system	Scanned image	Description
TUNNEL NOT APPLICABLE		100 metre Ordnance Survey grid line (on 0/S based maps only) Property fence line Building line Kerb line Kerb line on majority of ways & mains maps Cable tunnel or subway Borough or City boundary and UK Power Networks boundary UK Power Networks or
		UK Power Networks or Electrical boundary

Scenery for UK Power Networks use only - boxed in red			
NetMAP system	Scanned image	Description	
Inset Network – Contact xxxx IDNO for further information	Not applicable	Area of inset network - not the asset of UK Power Networks (only visible to UK Power Networks and their immediate contractors)	
THO HIGH	Not applicable	Proposed Cross Rail route (only visible to of UK Power Networks and their immediate contractors)	
	Not applicable	High pressure pipelines in the general vicinity (only visible to of UK Power Networks and their immediate contractors)	
not carry out any excavation without products pipeline route in the ger	Note: Pipelines are only viewable on NetMAP by UK Power Networks staff and their immediate contractors. Do not carry out any excavation without consent from the relevant agency - legally protected high pressure petroleum products pipeline route in the general vicinity - consult www.linewatch.co.uk for contacts and guidance. Pipeline contact numbers can also be found on the intranet – out of hours, contact our Control Centre.		
	Not applicable	Water - surface water (only visible to UK Power Networks and their immediate contractors)	
	Not applicable	Water - Source Protection Zone 1 (only visible to UK Power Networks and their immediate contractors)	
	Not applicable	Water - Source Protection Zone 2 (only visible to UK Power Networks and their immediate contractors)	
	Not applicable	Water - Source Protection Zone 3 (only visible to UK Power Networks and their immediate contractors)	
section continued on next page			

Scenery for UK Power Networks use only - boxed in red		
NetMAP system	Scanned image	Description
	Not applicable	Historical - Scheduled Monuments (only visible to UK Power Networks and their immediate contractors)
	Not applicable	Historical - Parks and Gardens (only visible to UK Power Networks and their immediate contractors)
	Not applicable	Historical - Areas of Archaeological Potential (AAP) (only visible to UK Power Networks and their Immediate contractors)
	Not applicable	Nature - Ramsar Wetlands of International Importance (only visible to UK Power Networks and their immediate contractors)
	Not applicable	Nature - Special Area of Conservation (SAC) (only visible to UK Power Networks and their immediate contractors)
	Not applicable	Nature - Special Protected Area (SPA) (only visible UK Power Networks and their immediate contractors)
	Not applicable	Nature - Site of Special and Scientific Interest (SSSI) (only visible to UK Power Networks and their immediate contractors)
section continued on next page		

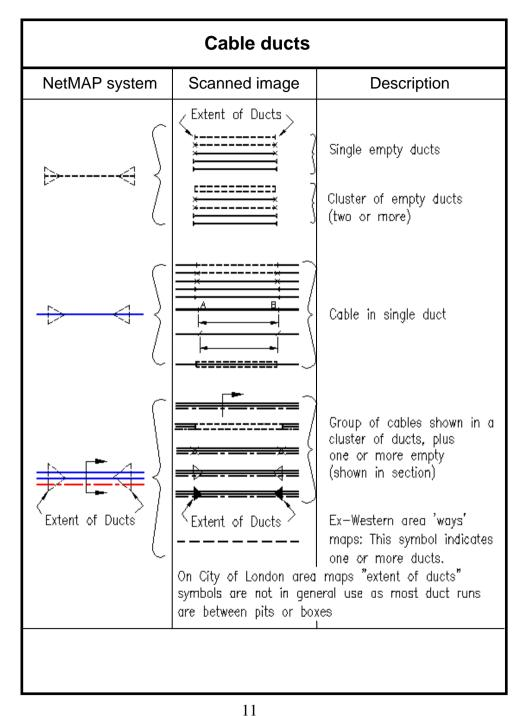
Scenery for UK Power Networks use only - boxed in red		
NetMAP system	Scanned image	Description
	Not applicable	Nature - Local Nature Reserve (only visible to UK Power Networks and their immediate contractors)
	Not applicable	Nature - National Nature Reserve (only visible to UK Power Networks and their immediate contractors)
	Not applicable	Nature - Area of Outstanding Natural Beauty (AONB) (only visible to UK Power Networks and their immediate contractors)
	Not applicable	Nature - National Park (only visible to UK Power Networks and their immediate contractors)
	Not applicable	Fluid filled cables - very high sensitivity (only visible to UK Power Networks and their immediate contractors)
	Not applicable	Fluid filled cables - high sensitivity (only visible to UK Power Networks and their immediate contractors)
	Not applicable	Fluid filled cables - medium sensitivity (only visible to UK Power Networks and their immediate contractors)
	Not applicable	Fluid filled cables - low sensitivity (only visible to UK Power Networks and their immediate contractors)

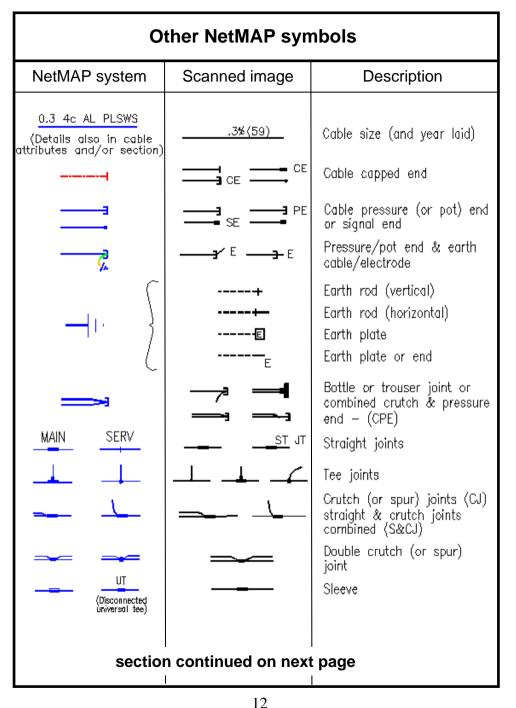
Primary distribution cables		
NetMAP system	Scanned image	Description
EHY CABLE	—— EHV Cobbe Route 259 ——— Not applicable —— 5—— 5—— 5 —— 5	UK Power Networks route (11,000 , 22,000 to 132,000 volts) Oil/gas cable stop Part of UK Power Networks cable route where cover is less than normal

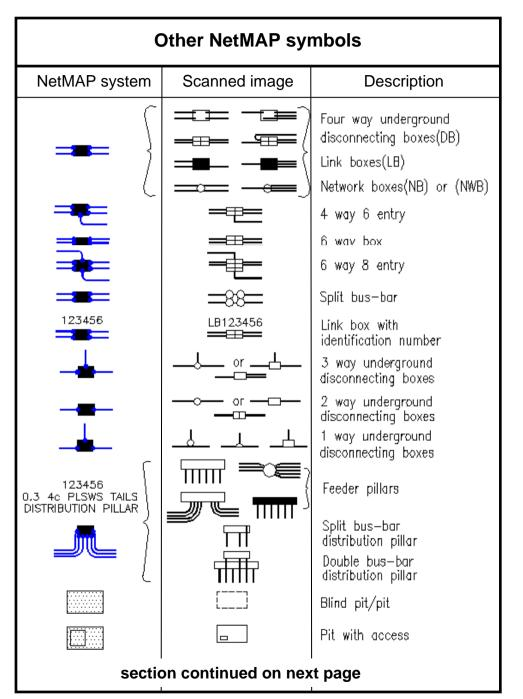
Secondary distribution cables		
NetMAP system	Scanned image	Description
(20kV) (11kV) (6.6kV)	.3 (AL) ³ / _c .15 ½ .3 (AL) ³ / _c 185 ½ .0225 ½ Not applicable	HV cable (up to 20kV) 3 phase LV cable (230V or 400/230V) 1 or 2 phase LV cable (230V or 400/230V) Pilot or Telephone cable, often not shown in plan if running with other cables Fibre—optic cable Earth cable HV or LV cable in duct Duct route(s) not containing live cables

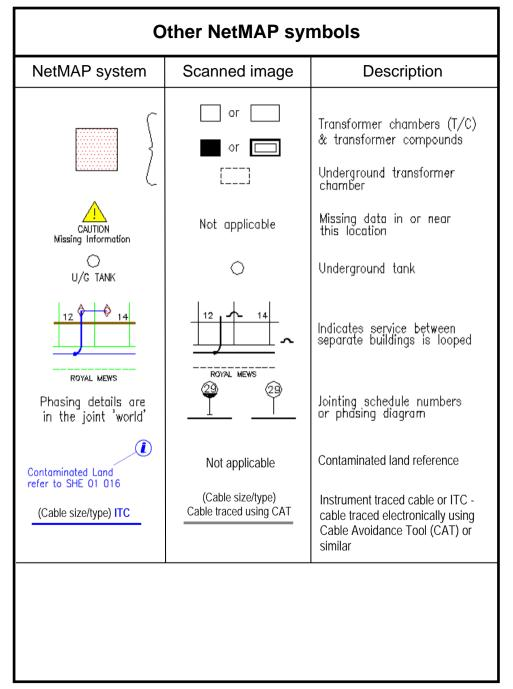
Cable terminology		
NetMAP system	Scanned image	Description
PL PLS PLST ar PLSW PLSTS PLSTS PLSWS PLSW PLST ar PLSW PLST PLSW PLST PLSW AI Cu WV CS PVC EPR XLPE SOL ax cx	PL PLS PLA PLTS PLDT PLWS PLBW LC & H LC & A LC & BA DSTA STA SWA AI Cu WV CS PVC EPR XLPE SOUDAL TRIPLEX TRIPLEX	Paper Lead Paper Lead Served Paper Lead Armoured Paper Lead Steel Tape Served Paper Lead Steel Wire Served Paper Lead Steel Wire Served Paper Lead Bright Wire Lead Covered & Hessian Lead Covered & Armoured Lead Covered & Bright Armoured Double steel tape armoured Steel Tope Armoured Steel Wire Armoured Aluminium Copper Waveconal Cansac Palyvinyl Chloride Ethylene Propylene Rubber Cross Linked Polyethylene Solid Aluminium Triplex (oluminium) Triplex (copper)

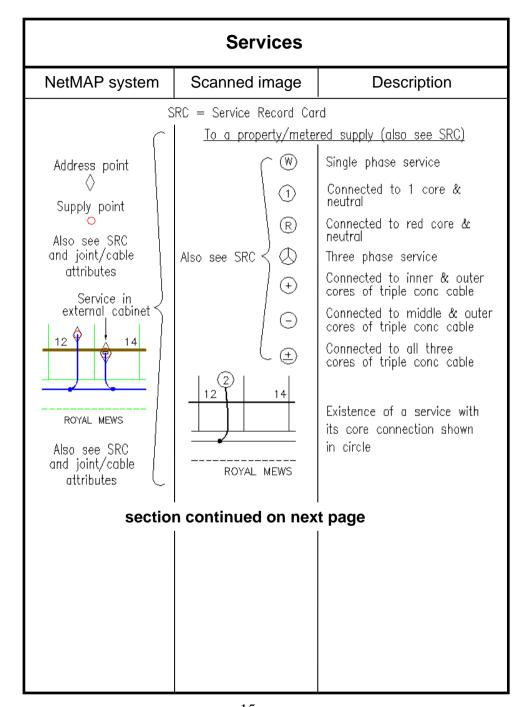
Cable size abbreviations		
NetMAP system	Scanned image	Description
1c c/c t/c 4c 3c CNE	% % % or T/cc % % (см)	Single core. Concentric cores Triple concentric cores Four cores Three cores and concentric neutrol — not of the Waveconal type
2c s/c 3c DC P Pr	% (or Tw) % % DC P Pr	Two cores (or twin) Split concentric cores Three cores Direct current Pilot Number of telephone pairs

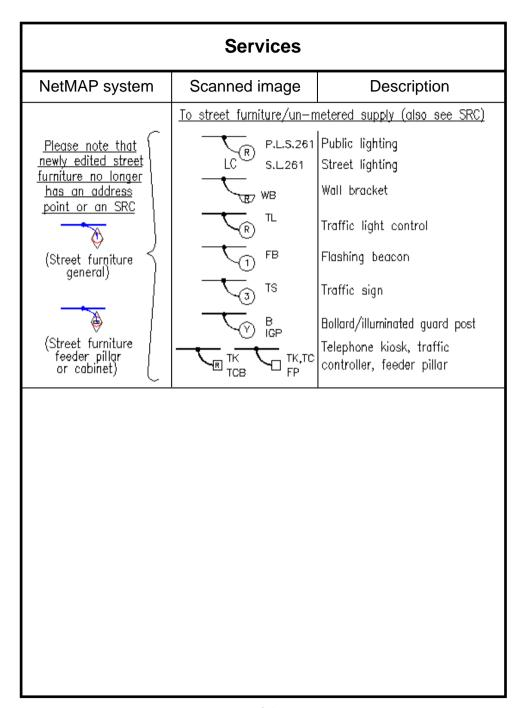












Symbols used in cross sections			
NetMAP sys	stem	Scanned image	Description
•		• •	Cable laid direct
•		● ●	Cable laid in duct
8		Ø 8	Blocked duct (sometimes used for unidentified cables)
0		0 0	Single earthenware duct
○ 2½" S		0	Single steel pipe
			Square cable duct
00		00	Group of circular ducts
		88	Group of circular ducts (Sykes)
			Group of square ducts (Doulton)
	(□°¹□ →	Cable trough
∇	}	(000)	Bitumen casing (Crompton)
	((· · · ·)	Bitumen filled iron trough (Trunks)
8		8	Bitumen casing (Tri-case)
:	section continued on next page		

Abbreviations used in cross sections		
NetMAP system	Scanned image	Description
EW F A P S C WI F PRD	E.W.D(s) or EW. F.P or F ar F.D ASB or A P S.P or S C.I or C or C.I.P W.I F or F.D PRD	Earthenware ducts Fibre duct Asbestos Plastic or pitch fibre Steel Cast iron Wrought iron pipe Fibre duct Plastic Rigiduct
Left blank — means NR E.V T/T N/A N/A-destination now anly shown in cable attribute	E.V.P or E.V T/T 3/62 or NOV 79 ABCD etc Please nate:	Depth not knawn No record Everite pipe Tape Tile Date cable laid HV cable destination (See section sheet HV ref)

unless otherwise stated

19

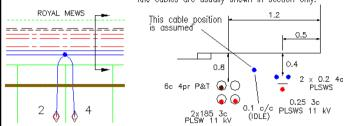
Typical plan and cross section representations

Multi-line composite NetMAP/vector representation

All areas - drawn/redrawn using NetMAP GIS

Cables shown in cross section viewed in direction of arrow.

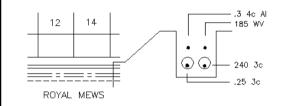
Idle cables are usually shown in section only.



Applies to all composite vector records in both shaded and unshaded areas of the anomalies map.

Multi-line representation - general composite raster (style 1) All areas

All cables are shown on plan and represented in section. Sections may be shown in plan view or on a supplementary sheet.



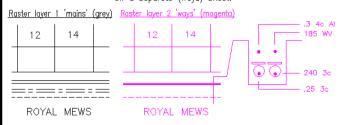
Applies to all composite raster records within the unshaded areas of the anomalies map.
Can also be found in some shaded areas — in particular the ex—North Eastern, shaded areas

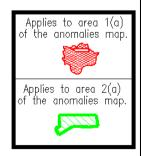
Main and ways representation – dual layer raster

Ex Western area Holborn and parts of Ex-South Eastern Area only

20

All cables are shown on plan and represented in cross section on a separate (ways) sheet.

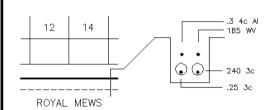


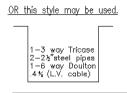


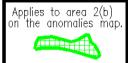
Typical plan and cross section representations

Single line representation - raster or vector data The City of London only

All cables are shown as a single line in plan. Sections may be written and not drawn.



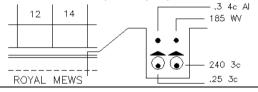


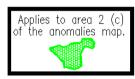


Multi-single line representation general (style 1)

Finsbury and Shoreditch only

Only the top cables in a vertical cable run are shown in the plan view. See the example below. Note that the two lower cables that are in ducts (in this instance), are not shown in plan. Therefore cross sections are particularly important, as each line represents one or more cables.





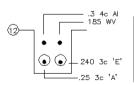
HV and LV map representation – dual layer raster Ex-North Eastern area only

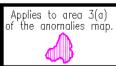
HV and LV cables are shown on separate raster layers. These layers MUST be read in conjunction with each other. Sections are shown on a combined supplementary section sheet in numerical sequence.

Raster layer 1 HV (red) Raster layer 2 LV (blue) Separate raster section sheet







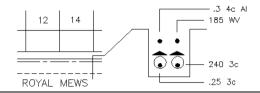


Typical plan and cross section representations

Multi-single line representation general (style 2)

Ex-North Eastern area only

In this area each voltage (HV and LV) is represented as an individual line. For example, three HV cables and four LV cables in the same run will be indicated by a single HV line and a single LV line. Therefore cross sections are particularly important, as each line represents one or more cables of that voltage.

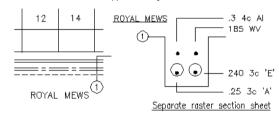




Multi-line representation - composite raster (style 2)

Ex North Eastern area only

All cables are individually shown in plan.
Sections are shown on a supplementary section sheet and recorded under the relevant road name.





Important note regarding sections:

It does not follow that if the number of cables shown in the cross section have been located, that all live cables have been found. You may have found an unrecorded cable, or a cable belonging to another authority.

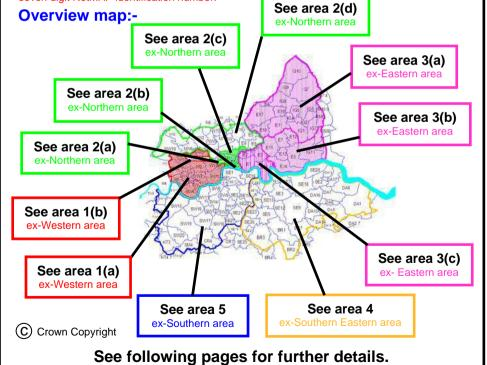
Regional NetMAP Anomalies - general overview:

The following pages explain the various major map style anomalies found within the London area. These styles are a legacy from the five individual London Electricity areas which were again formed from seventeen separately organised LEB districts. Areas with significant anomalies are shown in the following pages as cross-hatched areas. Areas with standard composite vector and raster layer information are shown as un-hatched areas.

Cautionary note: - any region or sub-region, either shaded or un-shaded, may contain some local anomalies not mentioned in the following pages - if in doubt, please contact the UK Power Networks Plan Provision team on telephone number 08701 963797.

All regions (1-5) will contain recently created composite vector (NetMAP/AutoCAD) data.

Recent work created using the NetMAP system and previously created using the AutoCAD system (as opposed to raster/scanned data) are recorded in the composite vector style shown on the UK Power Networks London area symbol sheet - see the first example on page 18 of this document. Recent data will be indicated by the existence of multi-coloured cables on the NetMAP system, but this may not be reflected on printed matter produced with a black and white printer. AutoCAD data looks similar to the coloured NetMAP data, but does not hold any cable 'attributes' when selected using the NetMAP system. These cables will be represented individually (multi-line representation). New NetMAP cross sections may be accessed electronically on the NetMAP system and are presented in printed format accompanied by a seven digit NetMAP identification number.



Region 1 ex-Western area

This region includes Westminster, Kensington, Chelsea, Hammersmith and Fulham. The region is covered by two map layer systems - region 1(a) mains and ways dual layer raster, and region 1(b) composite raster. The following explains this in greater detail.

Region 1(a) (hatched)



Mains and ways representation:

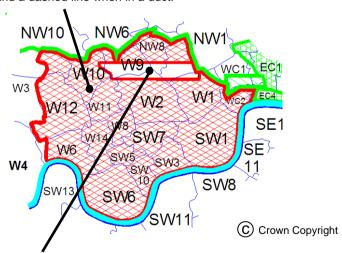
This system consists of two maps layers for the same area.

- The mains map shows all cable routes.
- The ways map shows pipe and duct routes with cross sections.

There are some enlargement sheets, cross sections and jointing details. EHV routes are shown on either the mains or the wavs map.

It is important that all these maps are read in conjunction with each other.

Caution: - It is also important to note that the kerb line detail on these maps is a dash/dot line, which on the majority of UK Power Networks Central (London) records would refer to an HV cable route. HV cables are shown as a solid line when laid direct and a dashed line when in a duct.



Region 1(b) (un-hatched)

Composite single layer (style 1) maps:

Whenever possible, all the information is on one map layer. There are some enlargement sheets in the Aberdeen Place area. Please note that the kerb line is shown as a dotted line and HV cables are shown as dash/dot lines.

Region 2 ex-Northern area

This region includes Islington, Hackney, the City of London and parts of Brent. Camden and Ealing. The region is covered by four map layer systems - Region 2(a) - mains and ways dual layer raster (Holborn area). Region 2(b) - single line representation (City of London), Region 2(c) - multi-single line representation (Finsbury and Shoreditch) and Region 2(d) - composite multi-line maps (all other areas). This following explains this in greater detail.

Region 2(a) (hatched)

Covers part of WC1 and WC2 (Holborn).

Mains and ways representation:

This system consists of two maps layers for the same area.

- The mains map shows all cable routes.
- ii) The ways map shows pipe and duct routes with cross sections.

Where needed, extra sheets have been added for enlargements, cross sections and jointing details. EHV routes are shown on the mains map layer.

It is important that all these maps are read in conjunction with each other.

Caution: - It is also important to note that the kerb line detail on these maps is a dash/dot line, which on the majority of UK Power Networks Central (London) records would refer to an HV cable route. HV cables are shown as a solid line when laid direct and a dashed line when in a duct.



Covers parts of postal areas EC1, EC2 and all of postal areas EC3 and EC4.

Single line representation maps:

Whenever possible, all the information is on one map layer .One line can represent any number of cables or ducts. It is therefore very important to use cross sections. In some cross sections details may be written and not drawn. In complex and redrawn areas, some detail may be drawn using multi-line representation. There are some enlargement sheets.

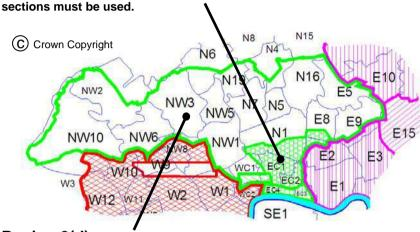
Region 2(c) (hatched)



Covers parts of postal areas EC1, EC2, N1, E1, E2 and E8,

Multi-single line representation (style 1) maps:

Whenever possible, all the information is on one map layer. When cables lay immediately above/below each other, it is shown as a single line. For example if six cables lay three on three, only three lines would indicate the six cables. If the cables were laid flat, six separate lines would be shown. It is therefore important not to assume that the lines drawn indicate the number of cables, at any point, Cross



Region 2(d) (un-hatched)

Covers all other postal areas in this region

Composite single layer (style 1) maps:

Whenever possible, all the information is on one map layer. There are some enlargement sheets.

Region 3 ex-North Eastern area

This region includes Tower Hamlets, Newham, Redbridge, Waltham Forest, Loughton (Epping) and Barking and Dagenham. This region is covered by three mapping systems.

Region 3(a) (hatched

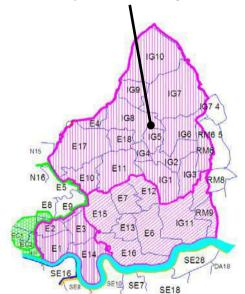
Separate HV and LV representation maps:

This system consists of two maps layers for the same area.

- i) The HV map layer showing HV cables and duct routes.
- The LV map layer showing LV cables and duct routes.

Cross sections for both HV and LV cable routes are shown on a separate sheet. EHV cable routes are shown on the HV map layer.

It is important that all these maps are read in conjunction with each other.



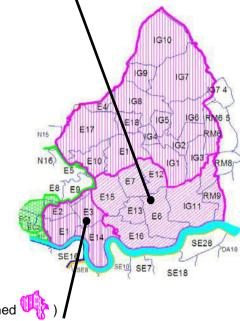
C Crown Copyright

Region 3(b) (hatched



A combination of composite single layer (style 1) and multi-single line (style 2):

Whenever possible, all the information is on one map layer. There are some enlargement sheets. There is a combination of map styles used in this area. Some areas may be conventional multi-line line representation with many areas of multisingle line representation. In the multi-line areas each (live) cable is shown individually in plan. In the multi-single line map areas, there is a single line for each voltage type, with a single HV line and a single LV line representing more than one cable run of each voltage (when applicable). Therefore a cable run containing three HV cable and four LV cables will be represented by one HV line and one LV



Region 3(c) (hatched

C Crown Copyright

A combination of composite single layer (style 2) and multi-single line (style 2):

Whenever possible, all the information is on one map layer. There are some enlargement sheets. In this area (postal code areas E1, E2, E3, E14 and part of E9), the cross sections are listed under each road name. It is therefore extremely important that you have the correct cross sections for the road you are working in.

There is a combination of map styles used in this area. Most areas are composite single layer (style 2) with some areas of multi-single line representation, as described in region 3(b).

Region 4 ex-South Eastern area

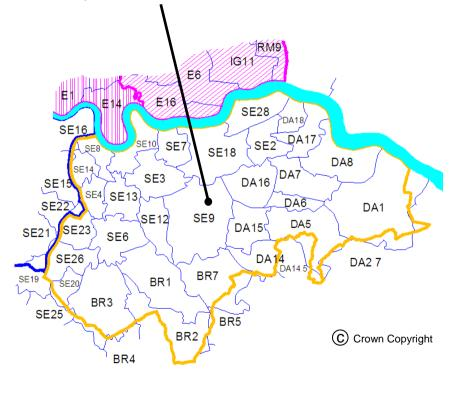
This region includes Lewisham, Greenwich, Bromley, Bexley and Dartford.

Nearly all maps are drawn in one style – single layer composite raster/vector.

Region 4 (un-hatched)

Composite single layer (style 1) with a small number of mains and ways representation maps :

Mainly composite maps - whenever possible, all the information is on one map layer. There are some enlargement and cross section sheets. Some maps do not show single phase services unless they are long and deviating. There are however some maps drawn using the mains and ways style. These are rare, but please be aware that they exist.



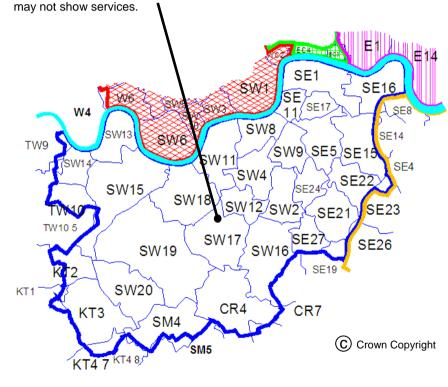
Region 5 ex-Southern area

This region includes Southwark, Lambeth, Wandsworth, Merton, Kingston upon Thames and Richmond upon Thames. All maps are drawn to one style - single layer composite raster/vector.

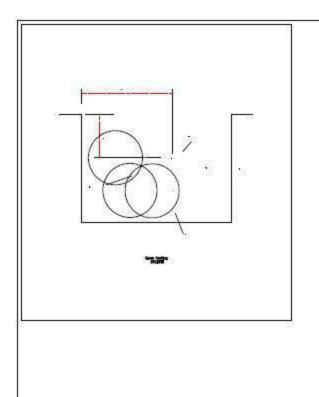
Region 5 (un-hatched)


Composite single layer (style 1) maps:


Composite maps - whenever possible, all the information is on one map layer. There are some enlargement and cross section sheets. A small number of maps may not show services





29










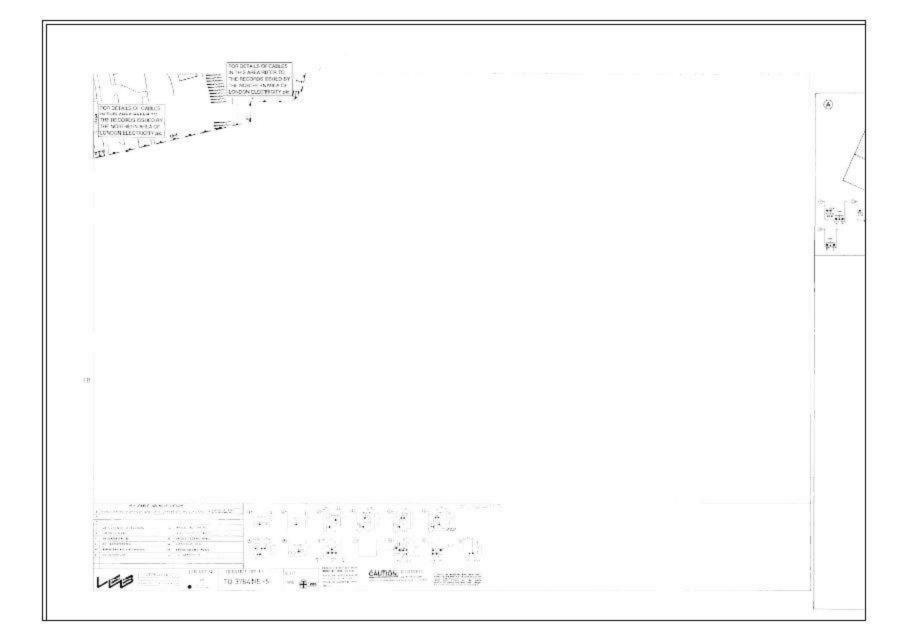


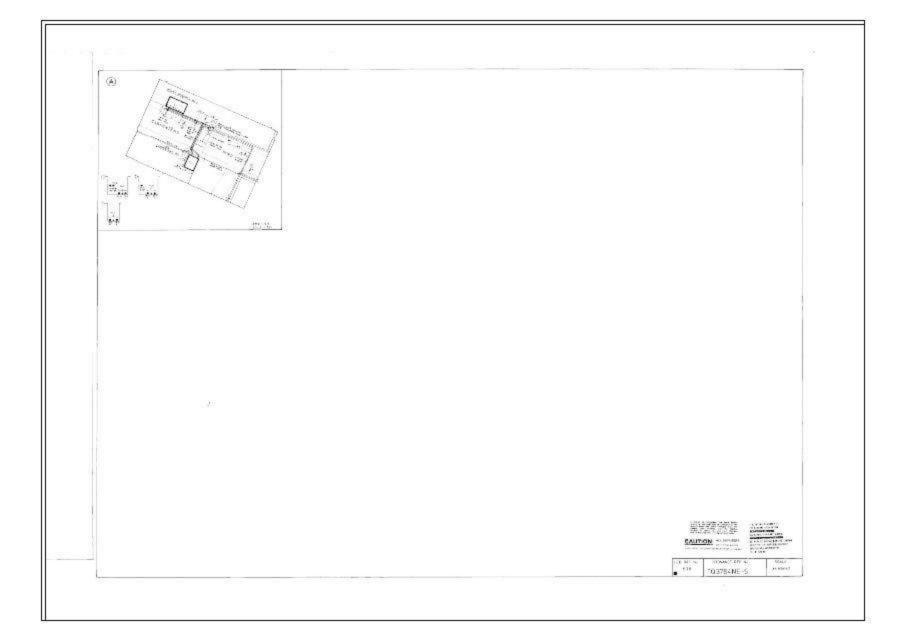


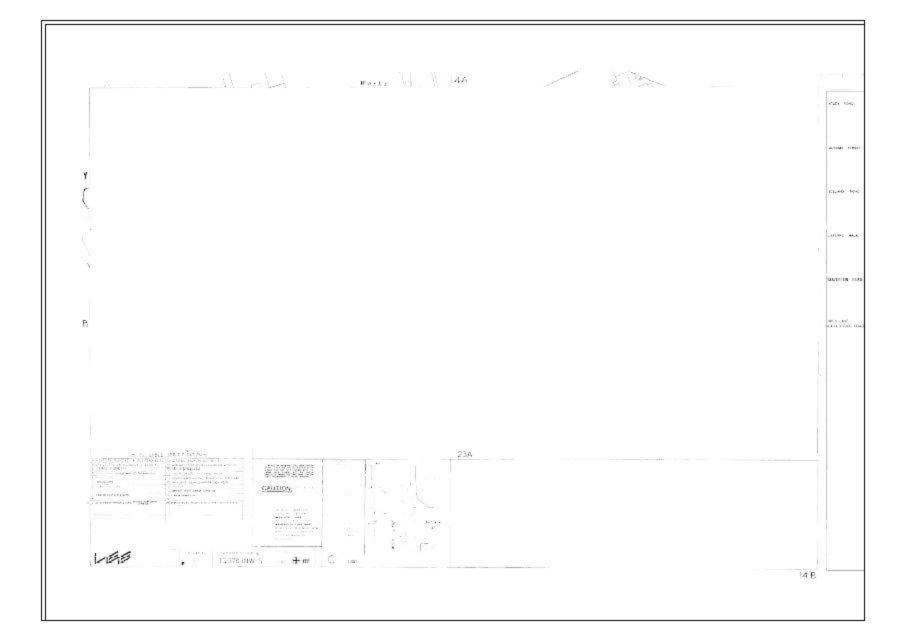





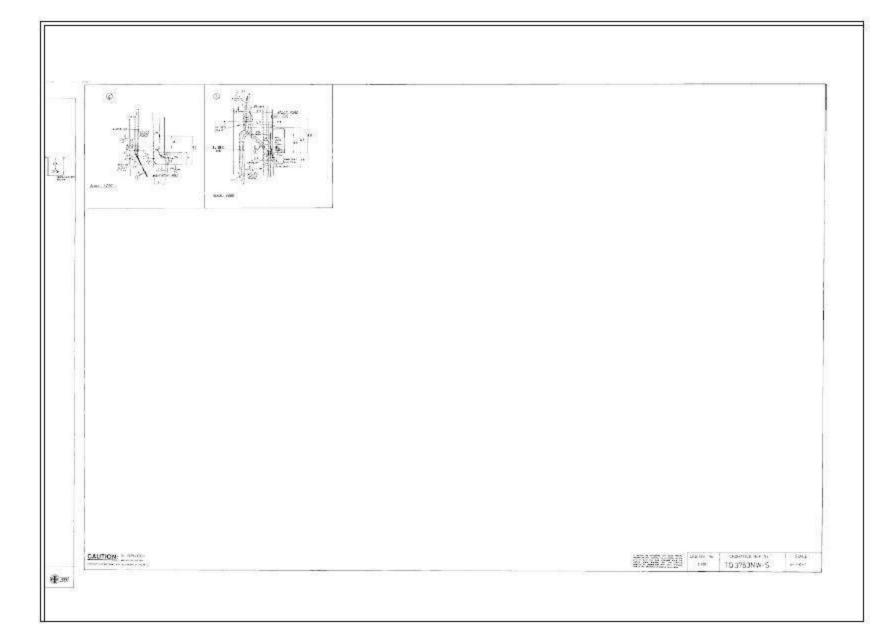










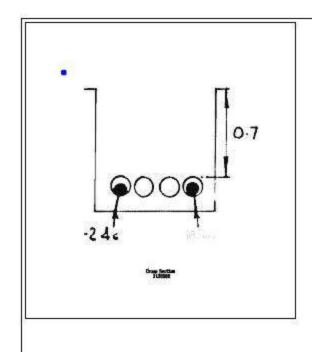



AND DITERS OF PARASE

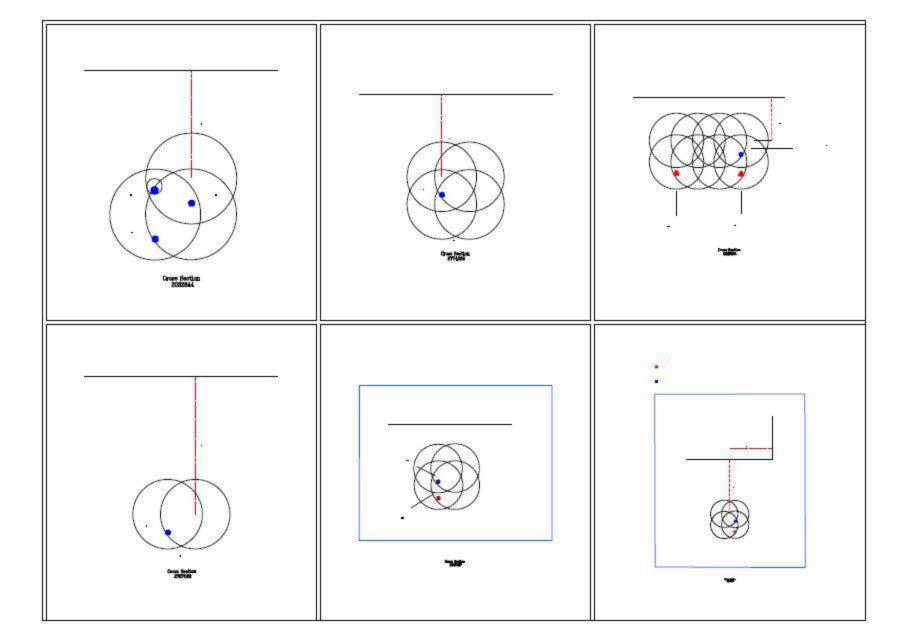
IN THIS APPEAR REPORT TO

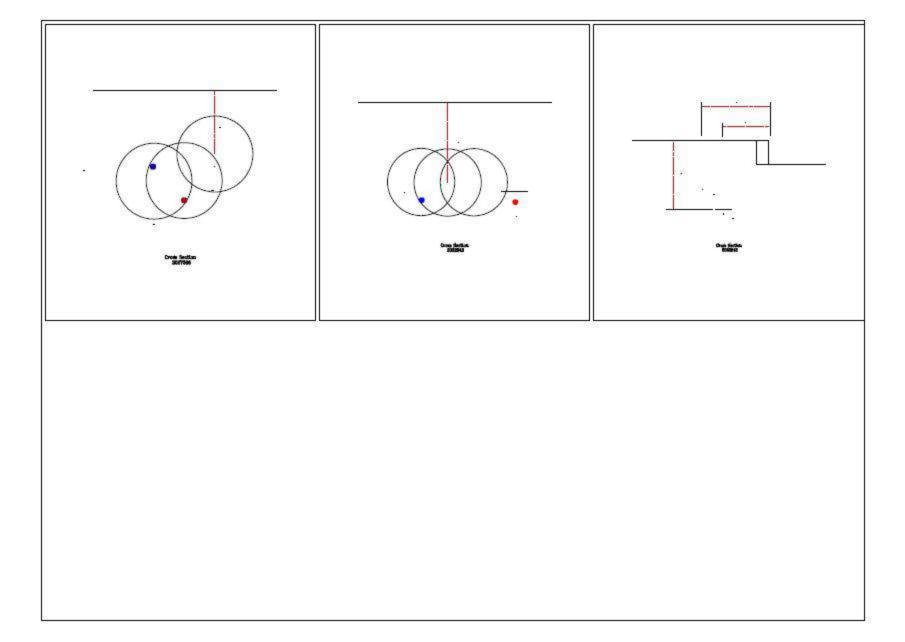
THE DITERS OF SECTION Tile ++ CHIL CHTPLETON # 10 1664 SW 5 100 CANTON A 1991 CONTROL SE

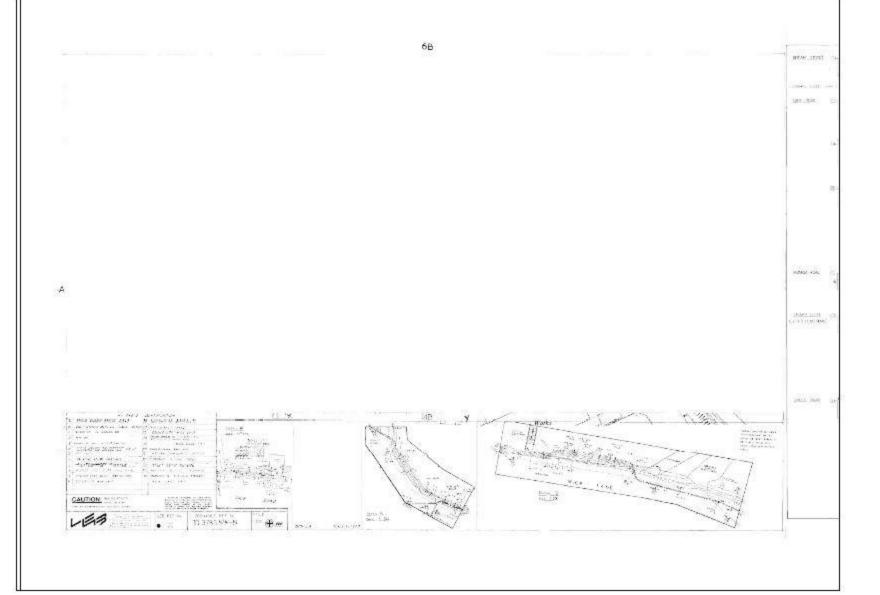
This year ware start of the TO SEASME-N
















Stephen Sawyer Technics Group Technics House Guildford Guildford Surrey GU4 7WA

Date: 20/03/2015

Our Ref: NL_TE_Z5_3SWX_140163

Your Ref: GRS00347

RE: Proposed Works, Growing Concerns Garden Centre, 2 Wick Lane, Tower Hamlets, Greater

London, E3 2NA

Thank you for your enquiry which was received on 20/03/2015. Please note this response and any attached map(s) are valid for 28 days.

An assessment has been carried out with respect to National Grid Electricity Transmission plc's and National Grid Gas plc's apparatus. Please note it does not cover the items listed in the section "Your Responsibilities and Obligations", including gas service pipes and related apparatus.

As your works are at a "proposed" stage, any maps and guidance provided are for information purposes only. This is not approval to commence work. You must submit a "Scheduled Works" enquiry at the earliest opportunity and failure to do this may lead to disruption to your plans and works. National Grid will endeavour to provide an <u>initial</u> assessment within 14 days of receipt of a Scheduled Works enquiry and dependent on the outcome of this, further consultation may be required.

In any event, for safety and legal reasons, works must not be carried out until a Scheduled Works enquiry has been completed and final response received.

Your Responsibilities and Obligations

The "Assessment" Section below outlines the detailed requirements that must be followed when planning or undertaking your scheduled activities at this location.

It is your responsibility to ensure that the information you have submitted is accurate and that all relevant documents including links are provided to all persons (either direct labour or contractors) working for you near National Grid's apparatus, e.g. as contained within the Construction (Design and Management) Regulations.

This assessment solely relates to National Grid Electricity Transmission plc (NGET) and National Grid Gas plc (NGG) apparatus. This assessment does **NOT** include:

- National Grid's legal interest (easements or wayleaves) in the land which restricts activity in proximity
 to National Grid's assets in private land. You must obtain details of any such restrictions from the
 landowner in the first instance and if in doubt contact National Grid.
- Gas service pipes and related apparatus
- Recently installed apparatus
- Apparatus owned by other organisations, e.g. other gas distribution operators, local electricity companies, other utilities, etc.

This communication does not constitute any formal agreement or consent for any proposed development work; either generally or with regard to National Grid's easements or wayleaves nor any planning or building regulations applications.

NGG and NGET or their agents, servants or contractors do not accept any liability for any losses arising under or in connection with this information. This limit on liability applies to all and any claims in contract, tort (including negligence), misrepresentation (excluding fraudulent misrepresentation), breach of statutory duty or otherwise. This limit on liability does not exclude or restrict liability where prohibited by the law nor does it supersede the express terms of any related agreements.

ASSESSMENT

Affected Apparatus

The National Grid apparatus that has been identified as being in the vicinity of your proposed works is:

- Low or Medium pressure (below 2 bar) gas pipes and associated equipment. (As a result it is highly likely that there are gas services and associated apparatus in the vicinity)
- Electricity Transmission underground cables and associated equipment

Requirements

BEFORE carrying out any work you must:

- Refer to the attached cable profile drawings (if any) which provide details about the location of National Grid's high voltage underground cables.
- Carefully read these requirements including the attached guidance documents and maps showing the location of National Grid apparatus.
- Contact the landowner and ensure any proposed works in private land do not infringe National Grid's legal rights (i.e. easements or wayleaves). If the works are in the road or footpath the relevant local authority should be contacted.
- Ensure that all persons, including direct labour and contractors, working for you on or near National Grid's apparatus follow the requirements of the HSE Guidance Notes HSG47 - 'Avoiding Danger from Underground Services' and GS6 – 'Avoidance of danger from overhead electric power lines'. This guidance can be downloaded free of charge at http://www.hse.gov.uk
- In line with the above guidance, verify and establish the actual position of mains, pipes, cables, services and other apparatus on site before any activities are undertaken.

GUIDANCE

Electricity Underground Cables Guidance:

http://www.nationalgrid.com/NR/rdonlyres/1174F509-0F16-4B68-8CF6-63FE27919E0A/51895/ElectricityUndergroundCableguidance.pdf

Excavating Safely - Avoiding injury when working near gas pipes:

http://www.nationalgrid.com/NR/rdonlyres/2D2EEA97-B213-459C-9A26-18361C6E0B0D/25249/Digsafe leaflet3e2finalamends061207.pdf

Standard Guidance

Essential Guidance document:

http://www.nationalgrid.com/NR/rdonlyres/6D6525F9-59EB-4825-BA89-DBD7E68882C7/51319/EssentialGuidance.pdf

General Guidance document:

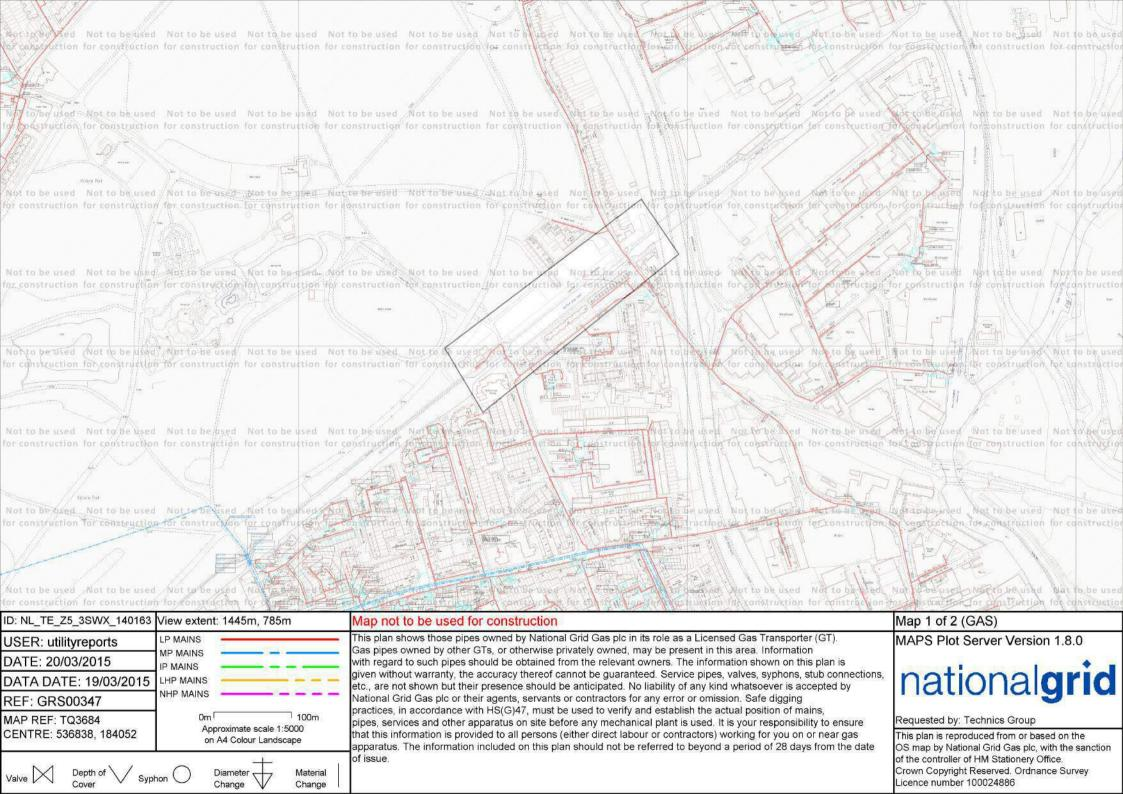
http://www2.nationalgrid.com/WorkArea/DownloadAsset.aspx?id=35103

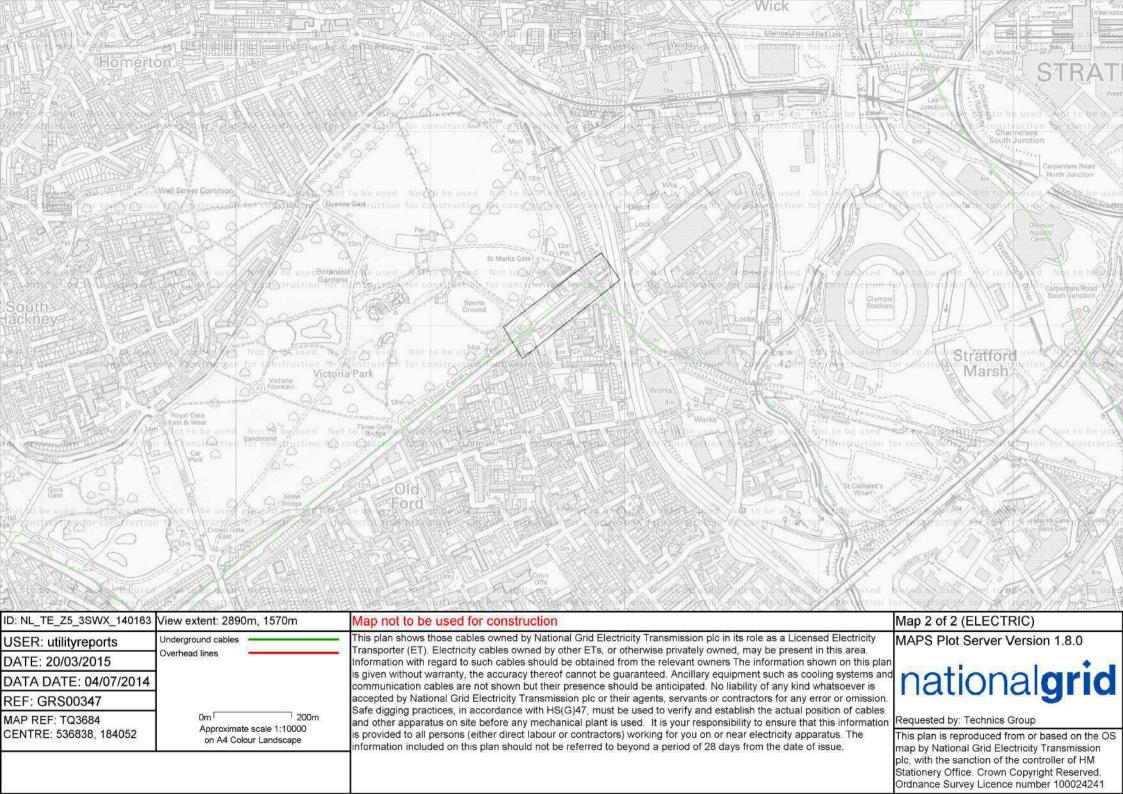
Excavating Safely in the vicinity of gas pipes guidance (Credit card):

http://www.nationalgrid.com/NR/rdonlyres/A3D37677-6641-476C-9DDA-E89949052829/44257/ExcavatingSafelyCreditCard.pdf

Excavating Safely in the vicinity of electricity cables guidance (Credit card):

http://www.nationalgrid.com/NR/rdonlyres/35DDEC6D-D754-4BA5-AF3C-D607D05A25C2/44858/ExcavatingSafelyCreditCardelectricitycables.pdf





ENQUIRY SUMMARY

Received Date

20/03/2015

Your Reference

GRS00347

Location

Centre Point: 536838, 184052

X Extent: 303 Y Extent: 276 Postcode: E3 2NA

Location Description: Growing Concerns Garden Centre, 2 Wick Lane, Tower Hamlets, Greater London, E3

2NA

Map Options

Paper Size: A4

Orientation: LANDSCAPE Requested Scale: 2500

Actual Scale: 1:5000 (GAS), 1:10000 (ELECTRIC)

Real World Extents: 1445m x 785m (GAS), 2890m x 1570m (ELECTRIC)

Recipients

utility.reports@technicsgroup.com

Enquirer Details

Organisation Name: Technics Group Contact Name: Stephen Sawyer

Email Address: utility.reports@technicsgroup.com

Telephone: 01483 230080

Address: Technics House, Guildford, Guildford, Surrey, GU4 7WA

Description of Works

Growing Concerns Garden Centre, 2 Wick Lane, Tower Hamlets, Greater London, E3 2NA

Enquiry Type

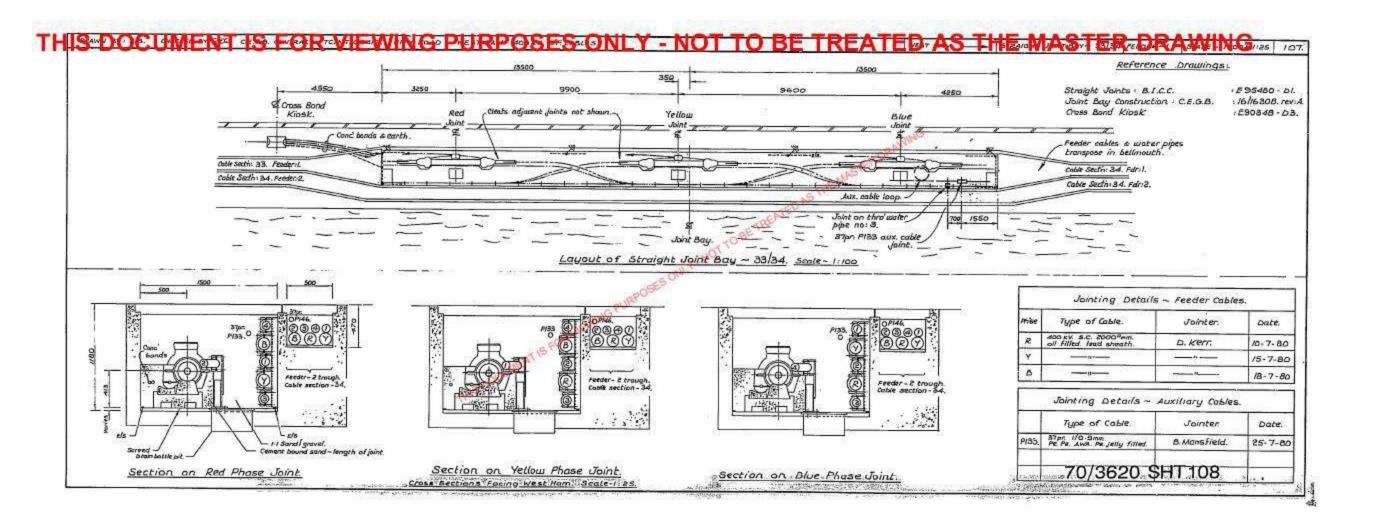
Proposed Works

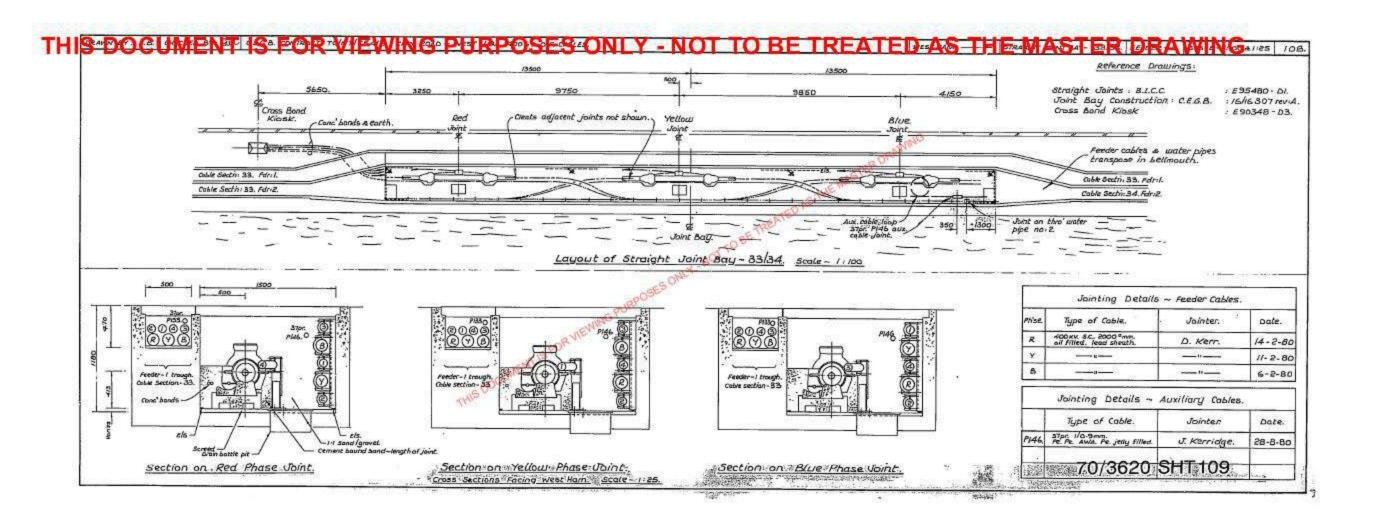
Activity Type

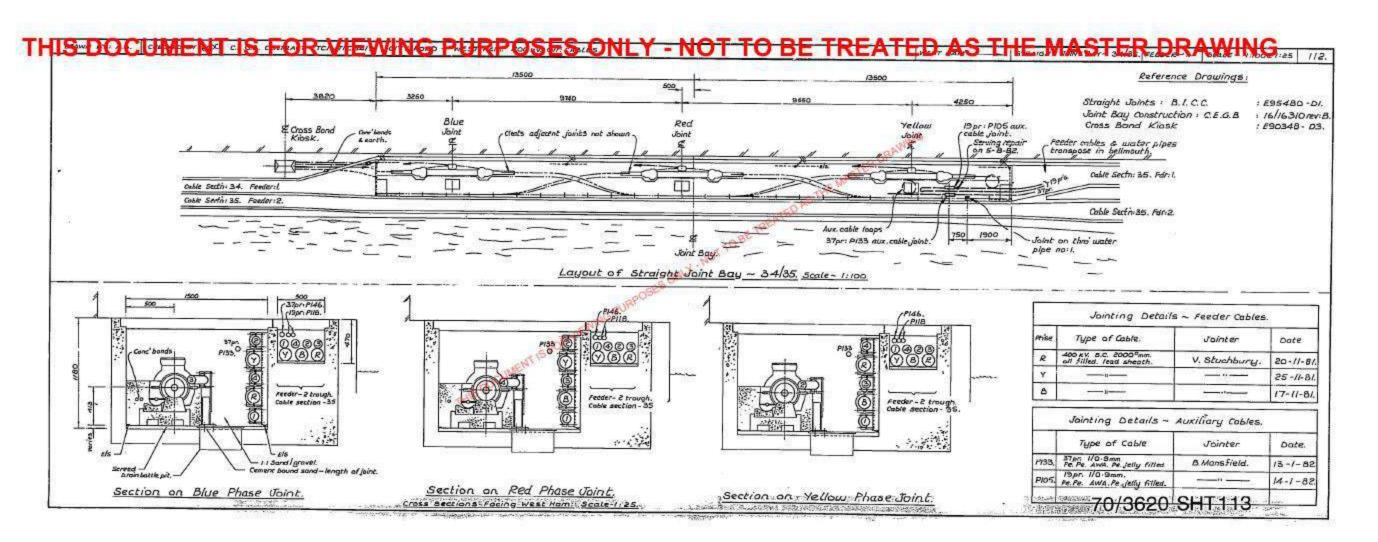
Utility Works

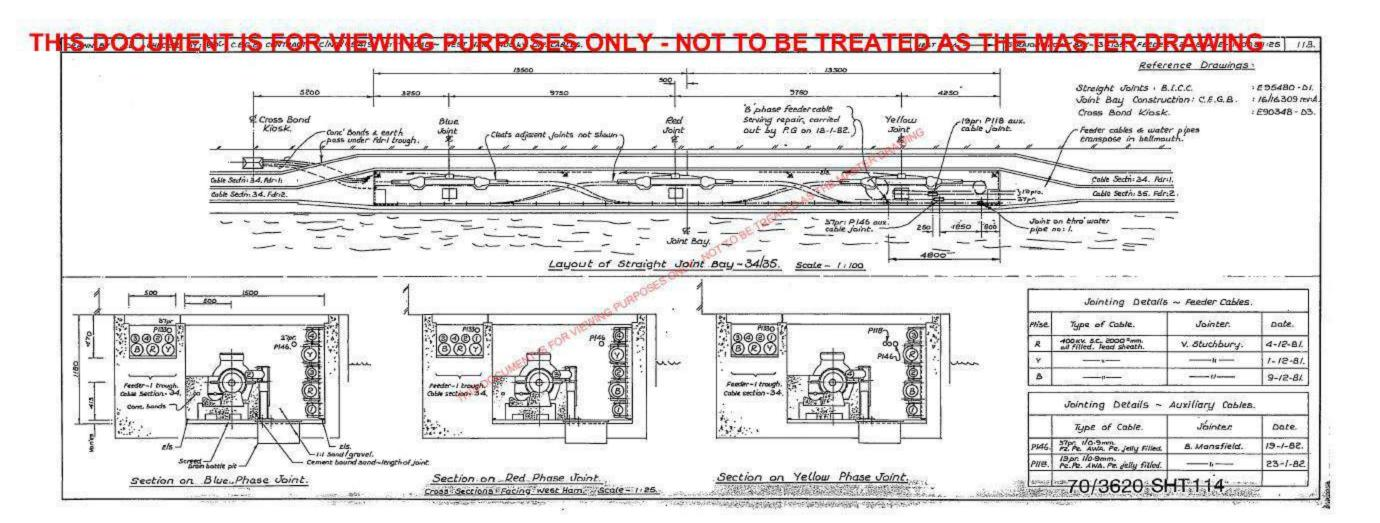
Work Types

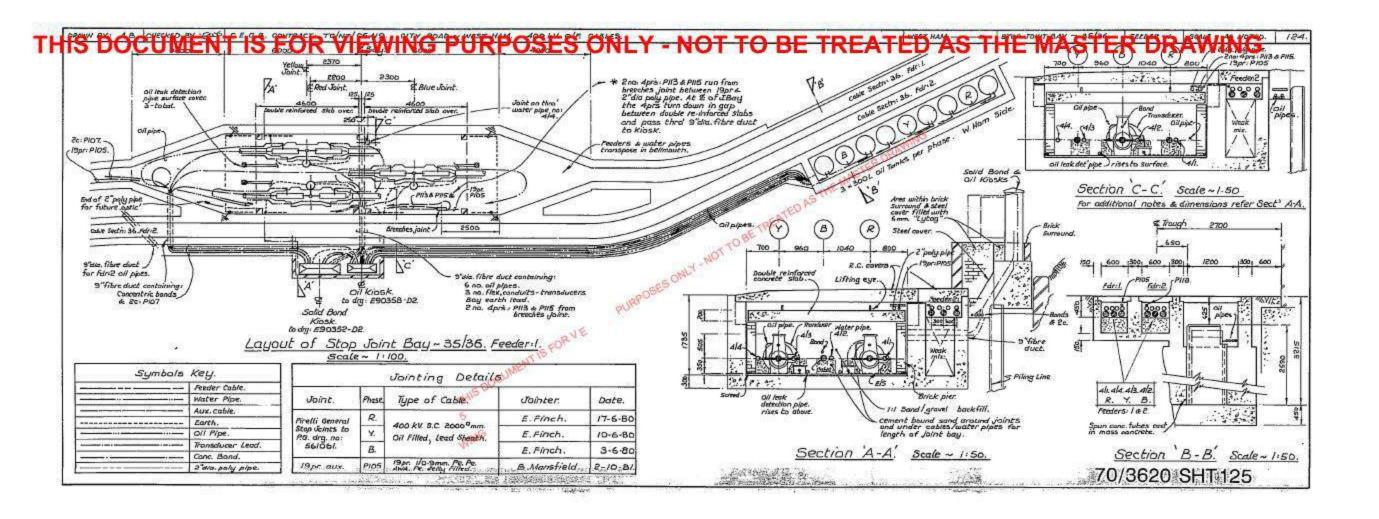
Work Type: Plans Only

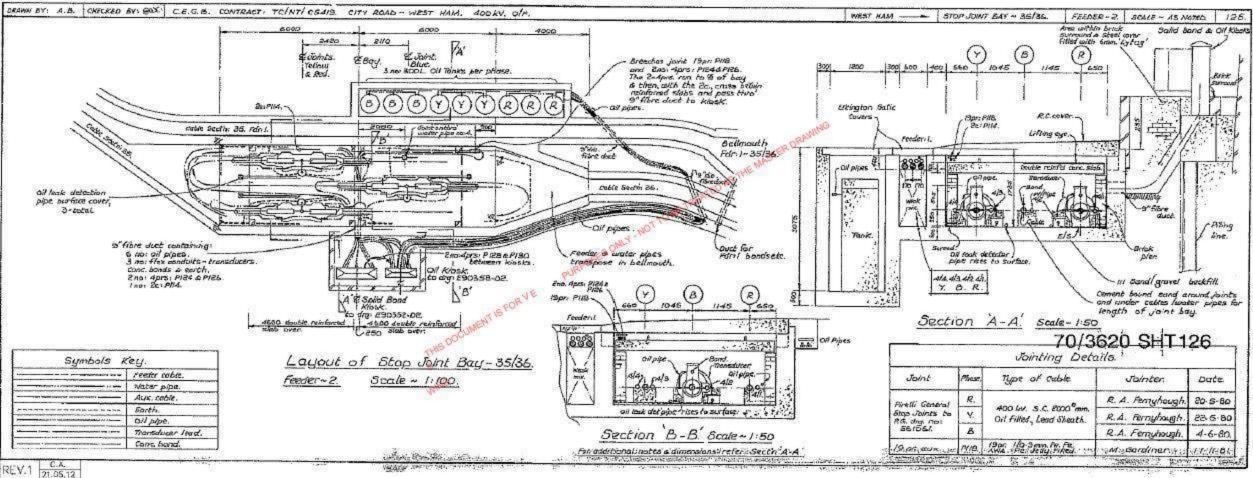




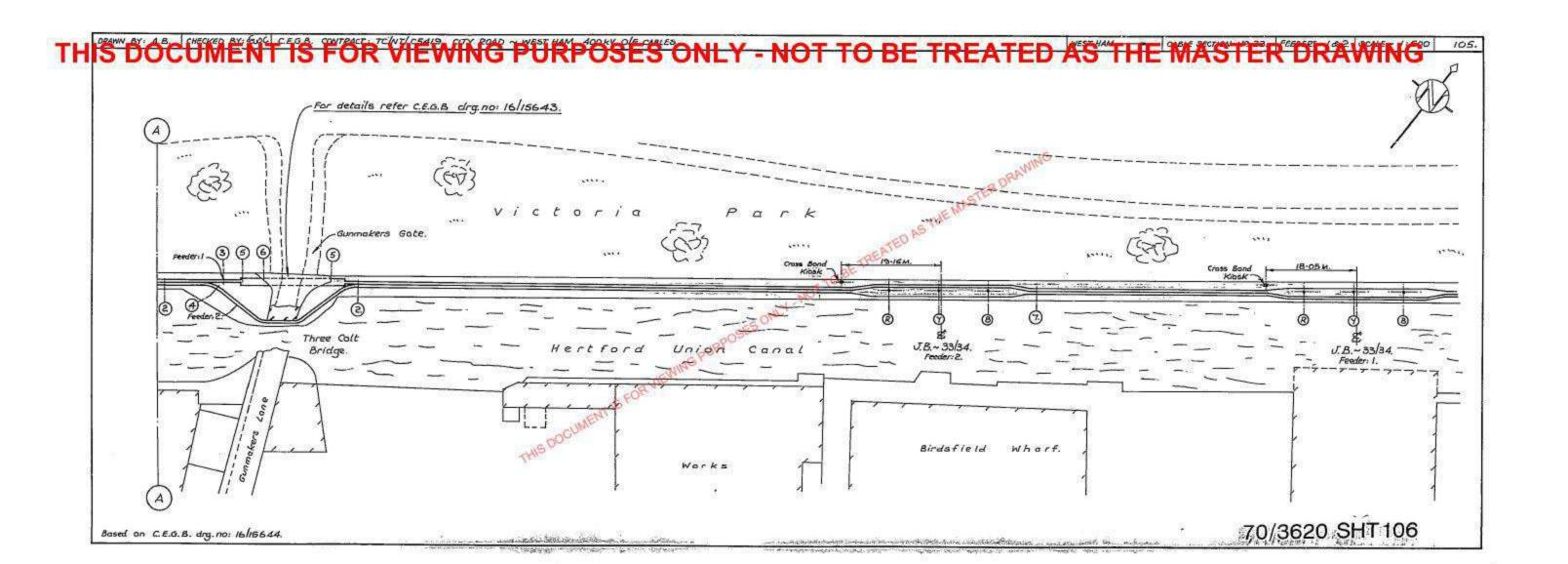






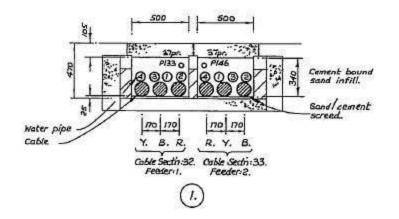


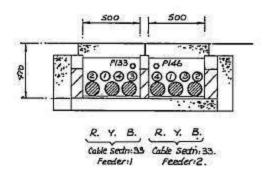
40.00 Solid Bond Kiesk Solid Bond Kiosk Hertford Union Canal Feeder: 2. Works Works Colour Canal Victoria Wharf. 70/3620 SHT105 Based on C.E.G.B. drg.no: 16/15642 rev: A.



70/3620 SHT107

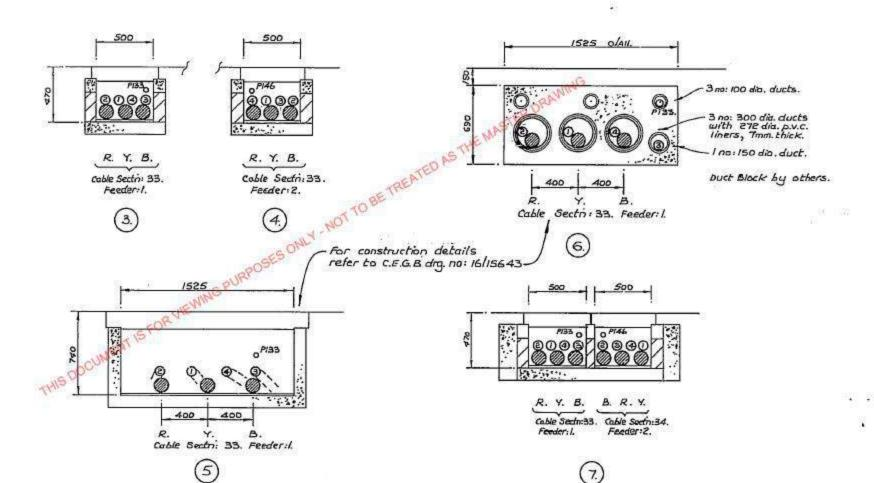
THIS DOCUMENT IS FOR VIEWING PURPOSES ONLY - NOT TO BE TREATED AS THE MASTER DRAWING

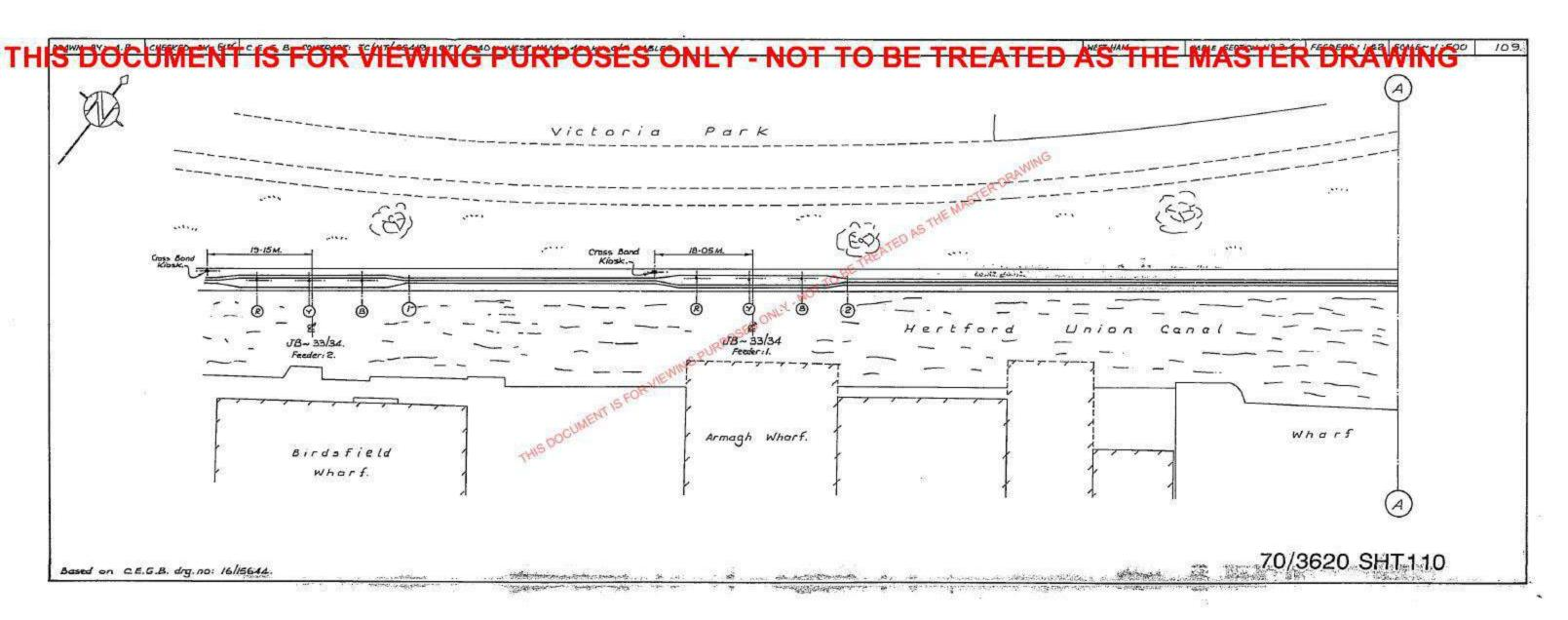






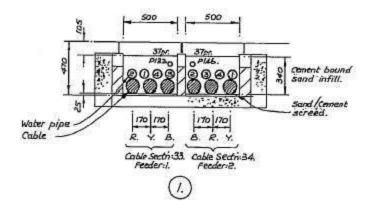
an order. Allega Statement and the same

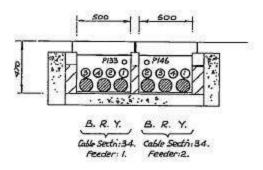




THIS DOCUMENT LAS ENOR WIEWING PURPOSES ONLY - NOT TO BE TREATED AS THE MASTER DRAWING Victoria Access Point. Canalside. 17-32M. Cross Bond cross Bond Klosk = Parnell Road Bridge Feeder: L - Redevelopment Area -Timber Yard Jodrell Road Based on C.E.G.B. drg. nos: 16/15644 & 16/15646 reviB. 70/3620 SHT111

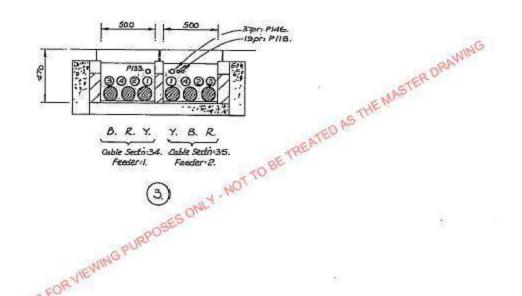
THIS DOCUMENT'IS FOR VIEWING PURPOSES ONLY - NOT TO BE TREATED AS THE MASTER DRAWING ALE-1125 111.





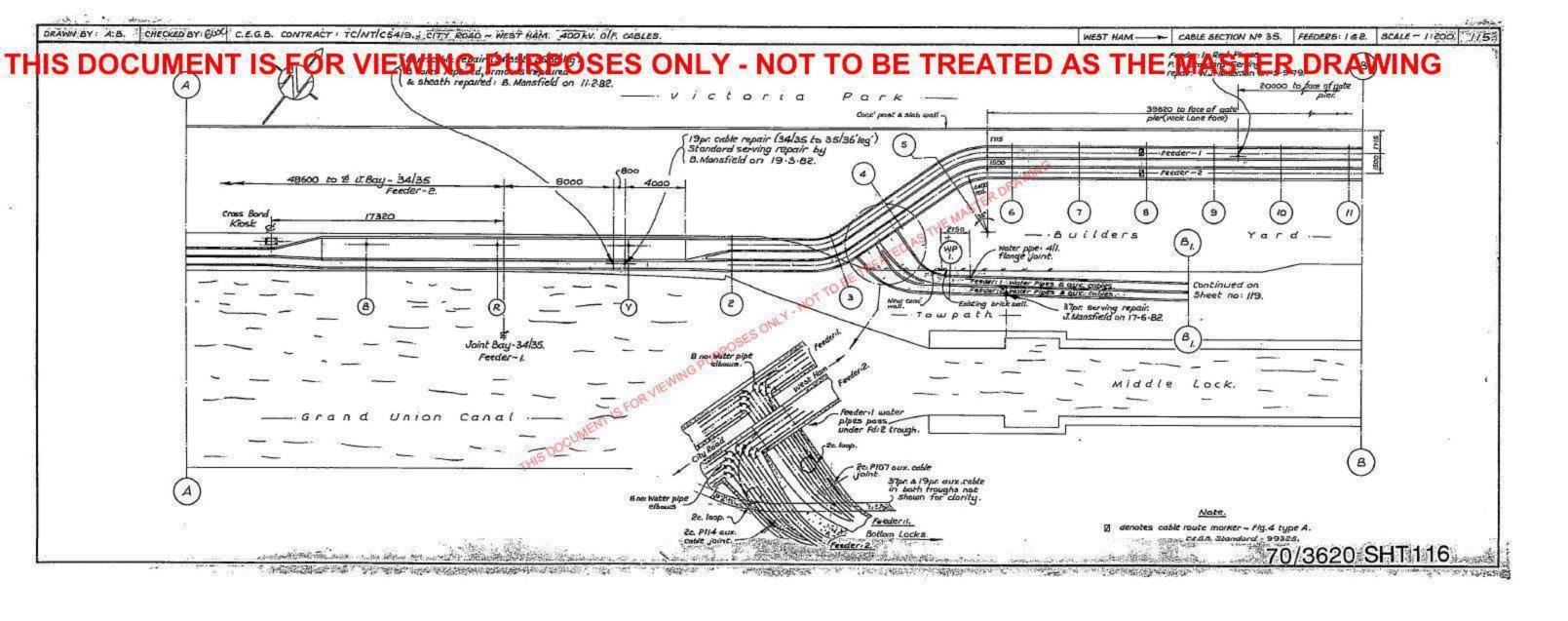
(2)

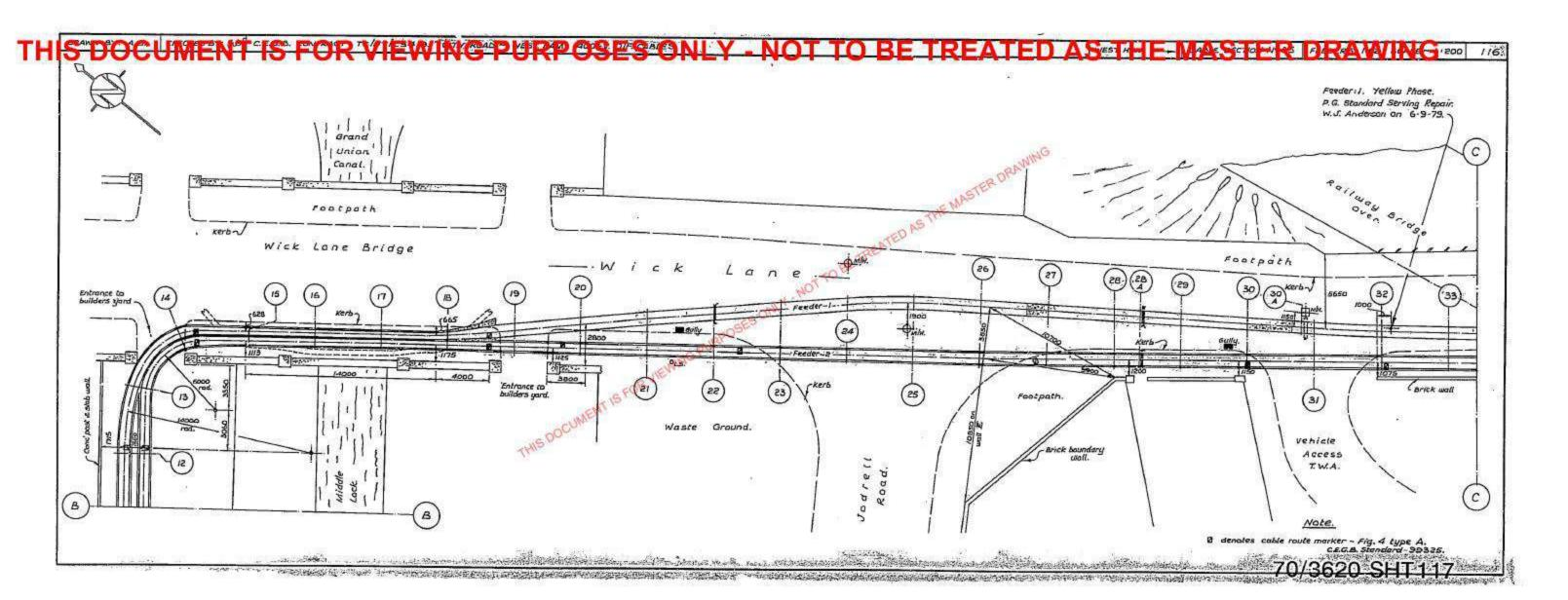
Trough construction & base screed by others.




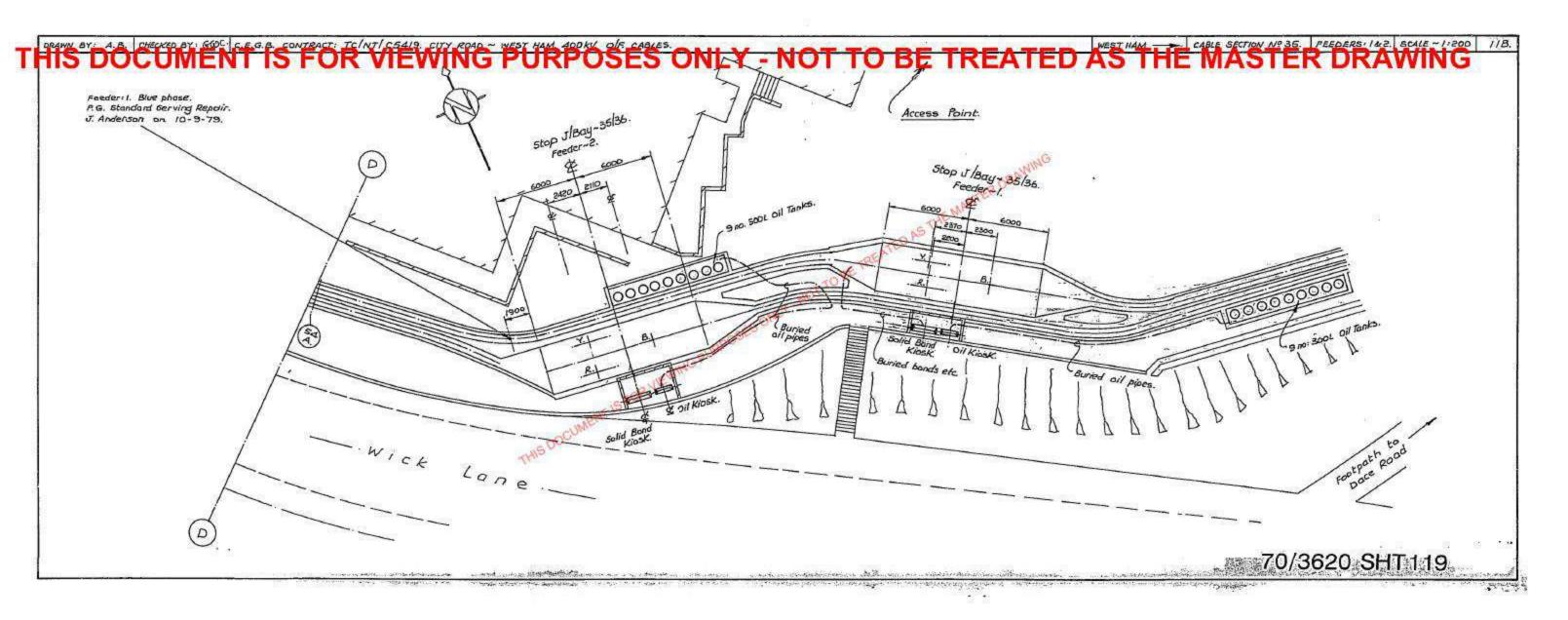
70/3620 SHT112

BURE SHARE SHOWS AND SHOWS THE

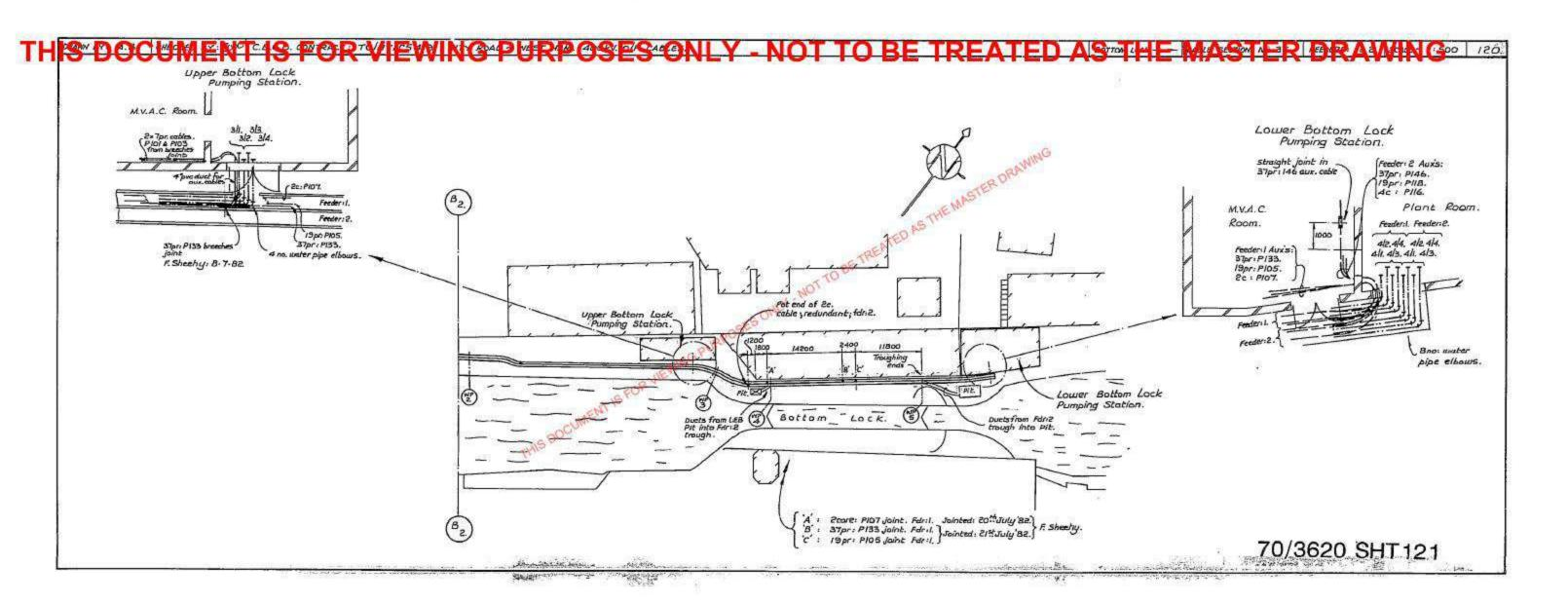


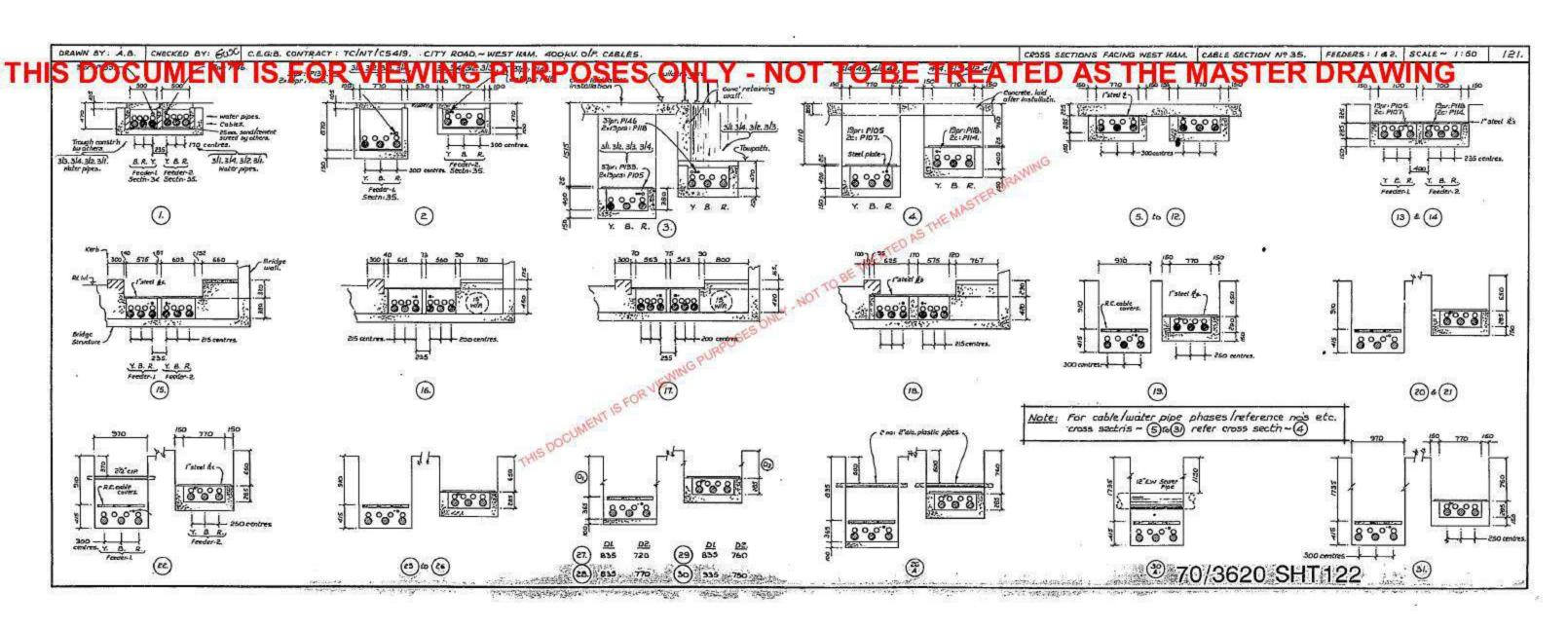


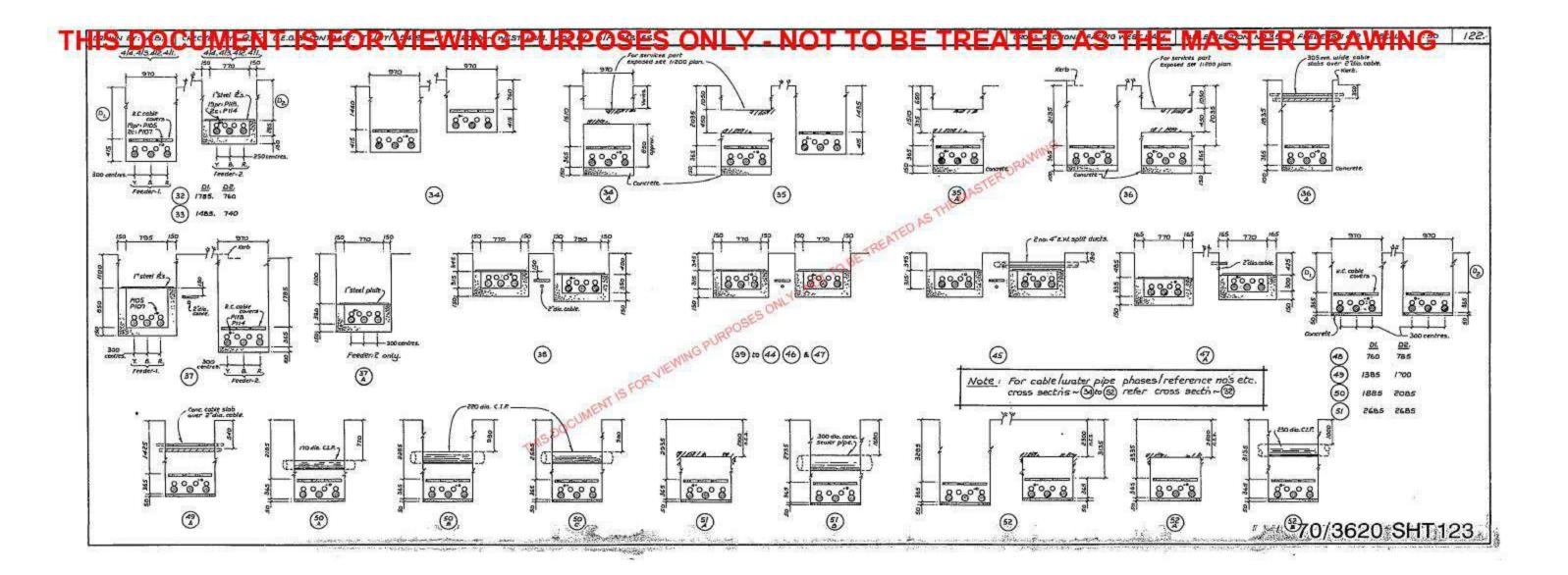


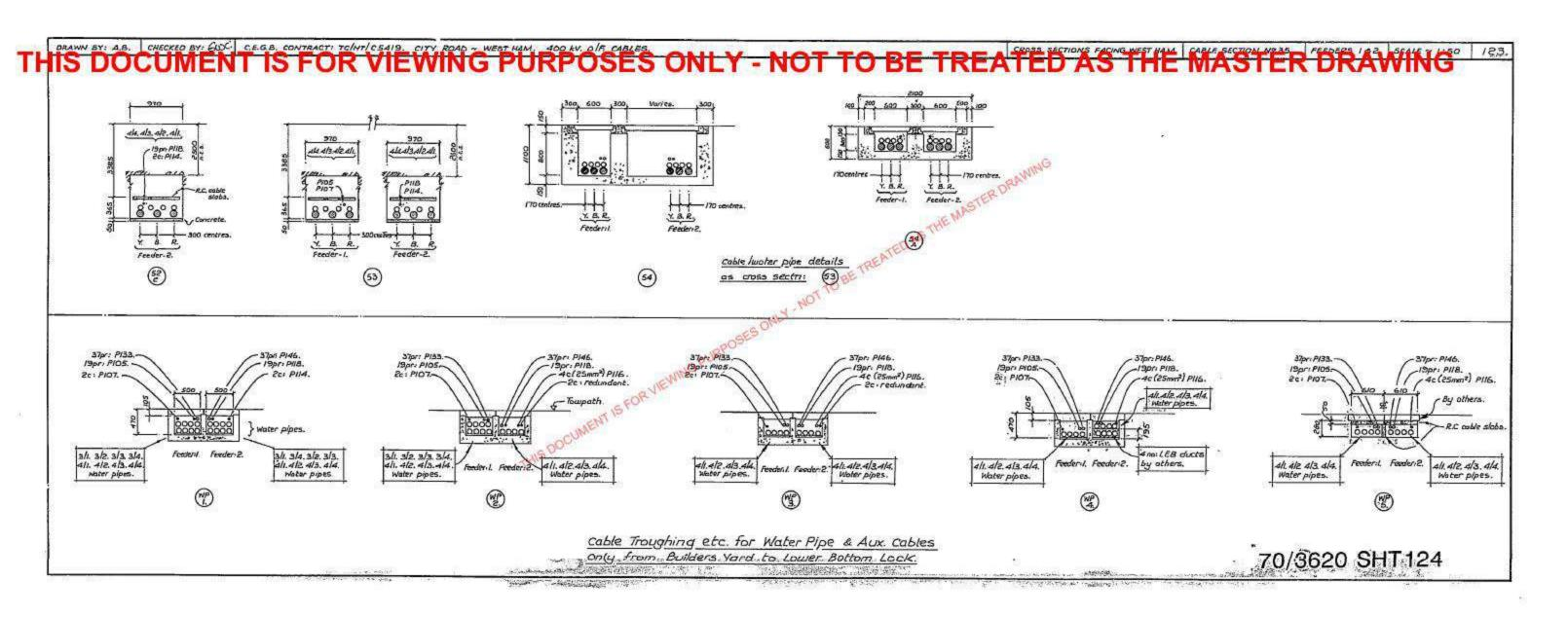


THIS DOCUMENT IS FOR VIEWING PURPOSES ONLY - NOT TO BE TREATED AS THE MASTER DRAWING BOTTOM LOCK --- CABLE SECTION Nº 35. FREDERS 1 62. BCALE - 1: 500 119. - Water Pipes to Outlet. Installed by others. Wick Lane 34.314. water Pipe Flanges. 4 4c : Ph6. 3/1. 3/2. 3/4. 3/3. PHO & PHE from Stpr: PH6 breethes joint. PH4 from JB:25/36 kinsk. PH6 from Lower Bollom Lock Plate. Potend of Ec. Cable : redundant. Park . --Ano. Water pipe elbours. a Builders Wick Lane From Sheets 115. Yard. Middle Lock. - Wick Jane Bridge. East Cross Motorway STps: Fdr: 2. Serving repair / carried out by B.Mansfield on 10-6-82. 70/3620 SHT120 process of the design of the second second second colling bank melli

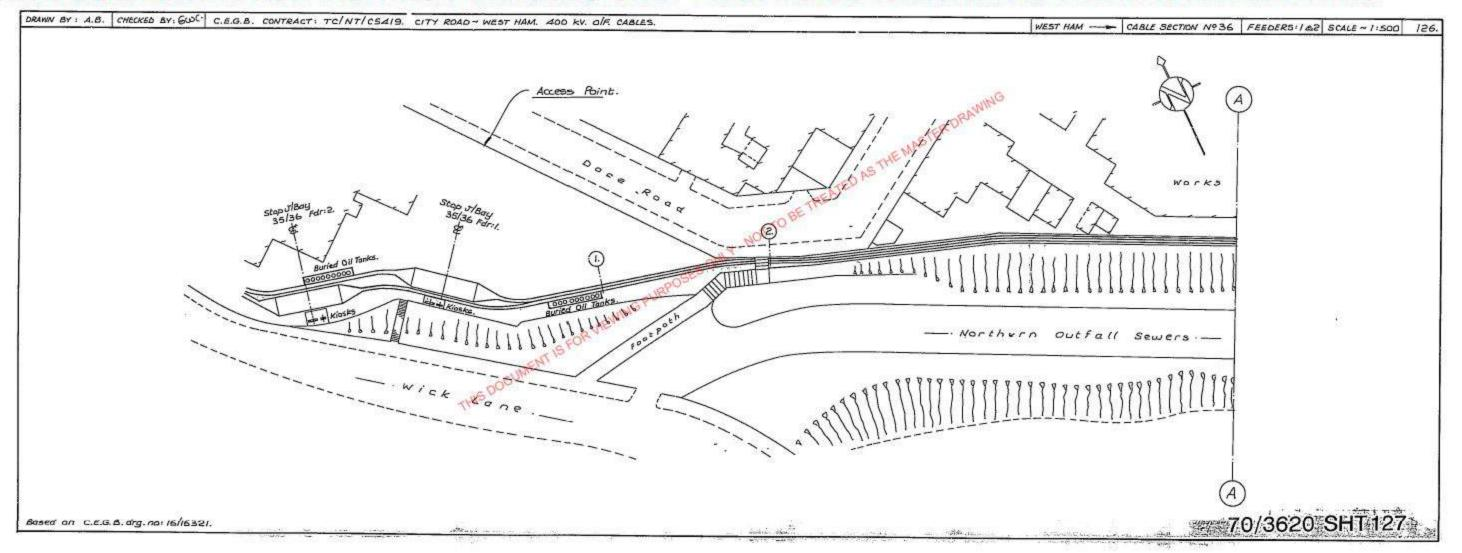






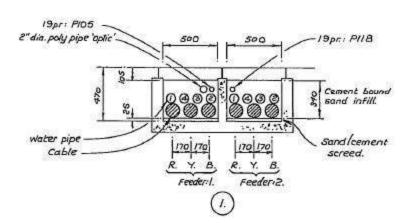


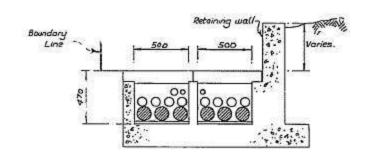
THIS DOCUMENT IS FOR VIEWING PURPOSES ONLY - NOT TO BE TREATED AS THE MASTER DRAWING



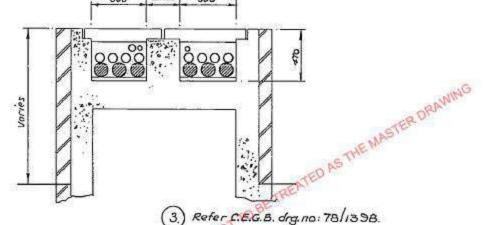
THIS DOGUMENT IS FOR VIEWING PURPLOSES WAY - NOTTO BETREATED A SESTIMA E-MIA SCHOOL REAVENING SOO 127. C.E.G.B. Cable Bridge Nº 4. Refer drg'no: 78/1390 & 91. For details of spiral refer C.E.G.B. drg.no: 78/1398. Northern Outfall Sewer Cross Bond Klosk. Fdr. 2: 70/3620 SHT128 Based on C.E.G.B. drgs: 16/16322 & 16/16321.

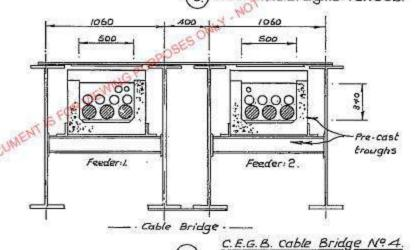
THIS DOCUMENT IS FOR VIEWING PURPOSES ONLY - NOT TO BE TREATED AS THE MASTER DRAWING

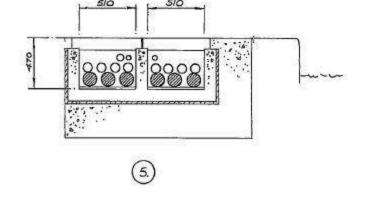












Note: For cable water pipe phases reference nos etc on cross sectris 2 to 5 refer cross sectris: 1

Refer dry no -78/1390 & 91.

70/3620 SHT129

Trough construction a base screed by others.





Gas



















Stephen Sawyer Technics Group Technics House Guildford Guildford Surrey GU4 7WA

Date: 20/03/2015

Our Ref: NL_TE_Z5_3SWX_140163

Your Ref: GRS00347

RE: Proposed Works, Growing Concerns Garden Centre, 2 Wick Lane, Tower Hamlets, Greater

London, E3 2NA

Thank you for your enquiry which was received on 20/03/2015. Please note this response and any attached map(s) are valid for 28 days.

An assessment has been carried out with respect to National Grid Electricity Transmission plc's and National Grid Gas plc's apparatus. Please note it does not cover the items listed in the section "Your Responsibilities and Obligations", including gas service pipes and related apparatus.

As your works are at a "proposed" stage, any maps and guidance provided are for information purposes only. This is not approval to commence work. You must submit a "Scheduled Works" enquiry at the earliest opportunity and failure to do this may lead to disruption to your plans and works. National Grid will endeavour to provide an <u>initial</u> assessment within 14 days of receipt of a Scheduled Works enquiry and dependent on the outcome of this, further consultation may be required.

In any event, for safety and legal reasons, works must not be carried out until a Scheduled Works enquiry has been completed and final response received.

Your Responsibilities and Obligations

The "Assessment" Section below outlines the detailed requirements that must be followed when planning or undertaking your scheduled activities at this location.

It is your responsibility to ensure that the information you have submitted is accurate and that all relevant documents including links are provided to all persons (either direct labour or contractors) working for you near National Grid's apparatus, e.g. as contained within the Construction (Design and Management) Regulations.

This assessment solely relates to National Grid Electricity Transmission plc (NGET) and National Grid Gas plc (NGG) apparatus. This assessment does **NOT** include:

- National Grid's legal interest (easements or wayleaves) in the land which restricts activity in proximity to National Grid's assets in private land. You must obtain details of any such restrictions from the landowner in the first instance and if in doubt contact National Grid.
- Gas service pipes and related apparatus
- Recently installed apparatus
- Apparatus owned by other organisations, e.g. other gas distribution operators, local electricity companies, other utilities, etc.

This communication does not constitute any formal agreement or consent for any proposed development work; either generally or with regard to National Grid's easements or wayleaves nor any planning or building regulations applications.

NGG and NGET or their agents, servants or contractors do not accept any liability for any losses arising under or in connection with this information. This limit on liability applies to all and any claims in contract, tort (including negligence), misrepresentation (excluding fraudulent misrepresentation), breach of statutory duty or otherwise. This limit on liability does not exclude or restrict liability where prohibited by the law nor does it supersede the express terms of any related agreements.

ASSESSMENT

Affected Apparatus

The National Grid apparatus that has been identified as being in the vicinity of your proposed works is:

- Low or Medium pressure (below 2 bar) gas pipes and associated equipment. (As a result it is highly likely that there are gas services and associated apparatus in the vicinity)
- Electricity Transmission underground cables and associated equipment

Requirements

BEFORE carrying out any work you must:

- Refer to the attached cable profile drawings (if any) which provide details about the location of National Grid's high voltage underground cables.
- Carefully read these requirements including the attached guidance documents and maps showing the location of National Grid apparatus.
- Contact the landowner and ensure any proposed works in private land do not infringe National Grid's legal rights (i.e. easements or wayleaves). If the works are in the road or footpath the relevant local authority should be contacted.
- Ensure that all persons, including direct labour and contractors, working for you on or near National Grid's apparatus follow the requirements of the HSE Guidance Notes HSG47 - 'Avoiding Danger from Underground Services' and GS6 – 'Avoidance of danger from overhead electric power lines'. This guidance can be downloaded free of charge at http://www.hse.gov.uk
- In line with the above guidance, verify and establish the actual position of mains, pipes, cables, services and other apparatus on site before any activities are undertaken.

GUIDANCE

Electricity Underground Cables Guidance:

http://www.nationalgrid.com/NR/rdonlyres/1174F509-0F16-4B68-8CF6-63FE27919E0A/51895/ElectricityUndergroundCableguidance.pdf

Excavating Safely - Avoiding injury when working near gas pipes:

http://www.nationalgrid.com/NR/rdonlyres/2D2EEA97-B213-459C-9A26-18361C6E0B0D/25249/Digsafe leaflet3e2finalamends061207.pdf

Standard Guidance

Essential Guidance document:

http://www.nationalgrid.com/NR/rdonlyres/6D6525F9-59EB-4825-BA89-DBD7E68882C7/51319/EssentialGuidance.pdf

General Guidance document:


http://www2.nationalgrid.com/WorkArea/DownloadAsset.aspx?id=35103


Excavating Safely in the vicinity of gas pipes guidance (Credit card):

http://www.nationalgrid.com/NR/rdonlyres/A3D37677-6641-476C-9DDA-E89949052829/44257/ExcavatingSafelyCreditCard.pdf

Excavating Safely in the vicinity of electricity cables guidance (Credit card):

http://www.nationalgrid.com/NR/rdonlyres/35DDEC6D-D754-4BA5-AF3C-D607D05A25C2/44858/ExcavatingSafelyCreditCardelectricitycables.pdf





ENQUIRY SUMMARY

Received Date

20/03/2015

Your Reference

GRS00347

Location

Centre Point: 536838, 184052

X Extent: 303 Y Extent: 276 Postcode: E3 2NA

Location Description: Growing Concerns Garden Centre, 2 Wick Lane, Tower Hamlets, Greater London, E3

2NA

Map Options

Paper Size: A4

Orientation: LANDSCAPE Requested Scale: 2500

Actual Scale: 1:5000 (GAS), 1:10000 (ELECTRIC)

Real World Extents: 1445m x 785m (GAS), 2890m x 1570m (ELECTRIC)

Recipients

utility.reports@technicsgroup.com

Enquirer Details

Organisation Name: Technics Group Contact Name: Stephen Sawyer

Email Address: utility.reports@technicsgroup.com

Telephone: 01483 230080

Address: Technics House, Guildford, Guildford, Surrey, GU4 7WA

Description of Works

Growing Concerns Garden Centre, 2 Wick Lane, Tower Hamlets, Greater London, E3 2NA

Enquiry Type

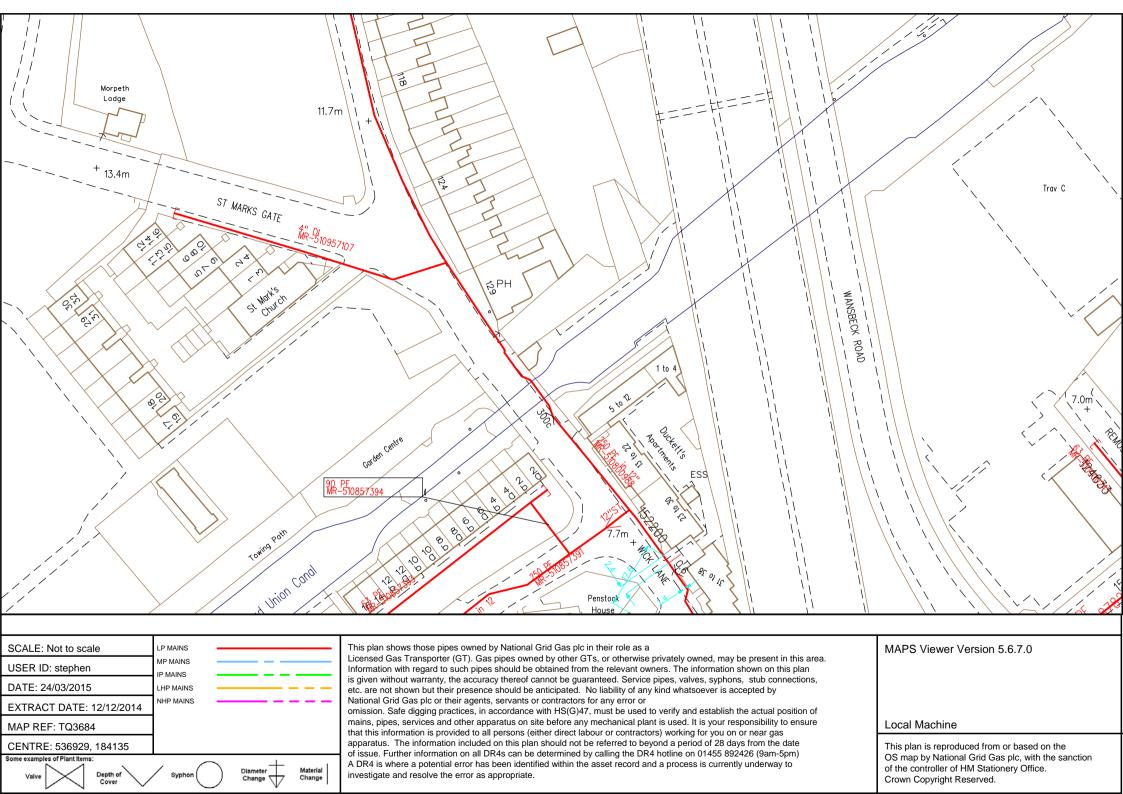
Proposed Works

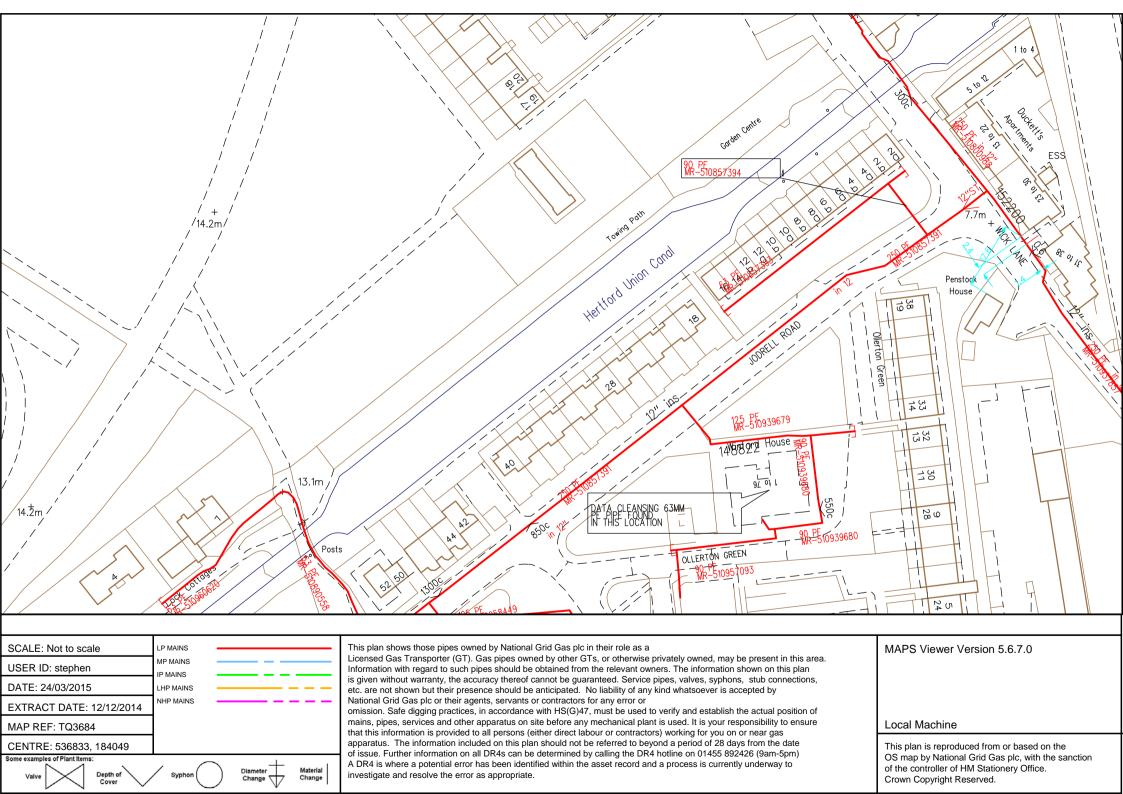
Activity Type

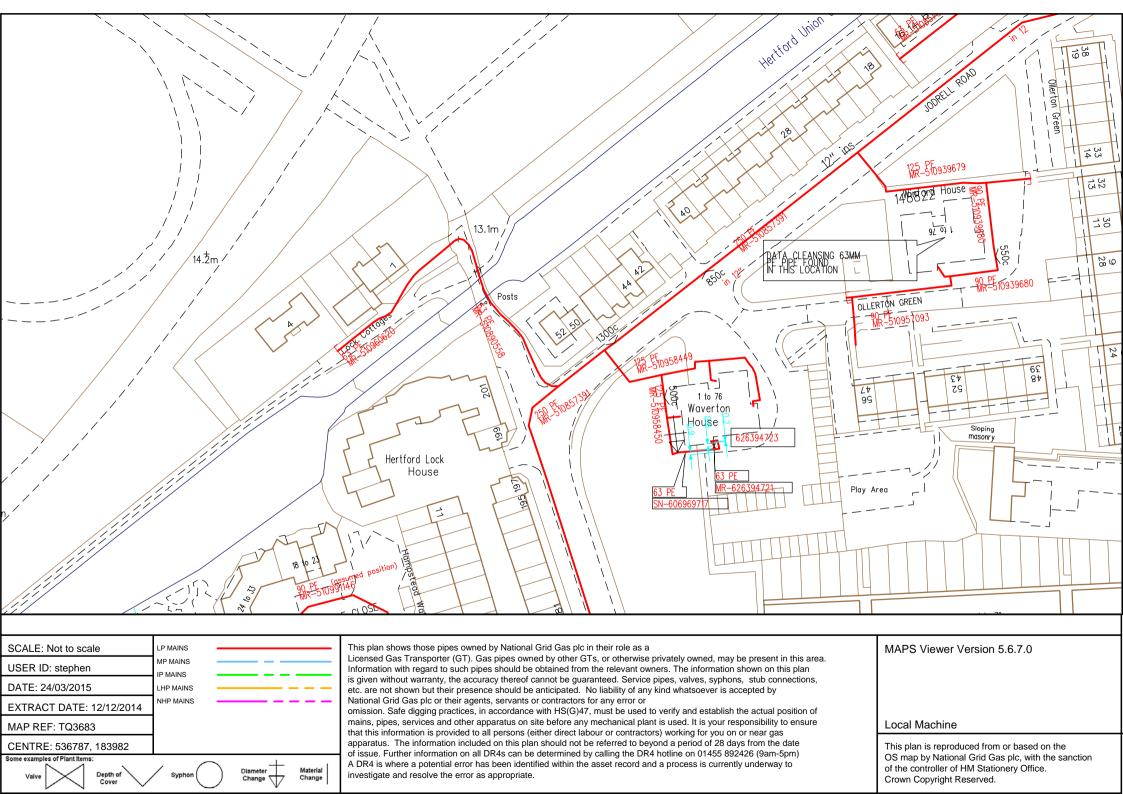
Utility Works


Work Types


Work Type: Plans Only




















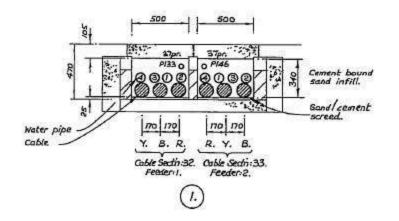


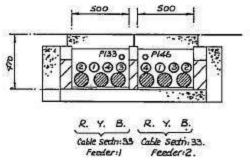


40.00 Solid Bond Kiesk Solid Bond Kiosk Hertford Union Canal Feeder: 2. Works Works Colour Canal Victoria Wharf. 70/3620 SHT105 Based on C.E.G.B. drg.no: 16/15642 rev: A.



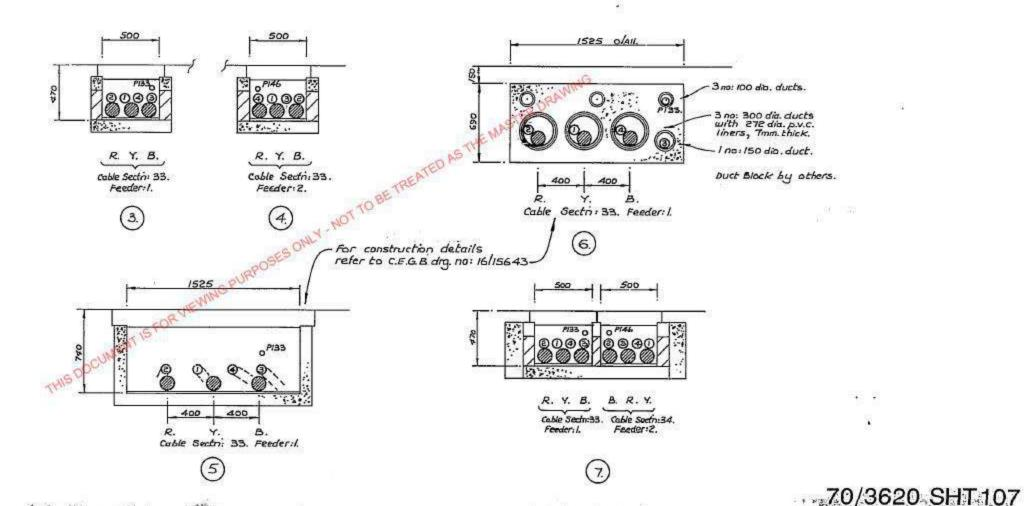
THIS DOCUMENT IS FOR VIEWING PURPOSES ONLY - NOT TO BE TREATED AS THE MASTER DRAWING









an order. Allega Statement and the same






THIS DOCUMENT LAS ENOR WIEWING PURPOSES ONLY - NOT TO BE TREATED AS THE MASTER DRAWING Victoria Access Point. Canalside. 17-32M. Cross Bond cross Bond Klosk = Parnell Road Bridge Feeder: L - Redevelopment Area -Timber Yard Jodrell Road Based on C.E.G.B. drg. nos: 16/15644 & 16/15646 reviB. 70/3620 SHT111


THIS DOCUMENT'IS FOR VIEWING PURPOSES ONLY - NOT TO BE TREATED AS THE MASTER DRAWING ALE-1125 111.






(2)


Trough construction & base screed by others.





70/3620 SHT112

BURE SHARE SHOWS AND SHOWS THE













THIS DOCUMENT IS FOR VIEWING PURPOSES ONLY - NOT TO BE TREATED AS THE MASTER DRAWING BOTTOM LOCK --- CABLE SECTION Nº 35. FREDERS 1 62. BCALE - 1: 500 119. - Water Pipes to Outlet. Installed by others. Wick Lane 34.314. water Pipe Flanges. 4 4c : Ph6. 3/1. 3/2. 3/4. 3/3. PHO & PHE from Stpr: PH6 breethes joint. PH4 from JB:25/36 kinsk. PH6 from Lower Bollom Lock Plate. Potend of Ec. Cable : redundant. Park . --Ano. Water pipe elbours. a Builders Wick Lane From Sheets 115. Yard. Middle Lock. - Wick Jane Bridge. East Cross Motorway STps: Fdr: 2. Serving repair / carried out by B.Mansfield on 10-6-82. 70/3620 SHT120 process of the transfer of the state of the colling bank melli












THIS DOCUMENT IS FOR VIEWING PURPOSES ONLY - NOT TO BE TREATED AS THE MASTER DRAWING




THIS DOGUMENT IS FOR VIEWING PURPLOSES WAY - NOTTO BETREATED A SESTIMATE - MIASCIPATINES. DEREAVA IN G. 500 127. C.E.G.B. Cable Bridge Nº 4. Refer drg'no: 78/1390 & 91. For details of spiral refer C.E.G.B. drg.no: 78/1398. Northern Outfall Sewer Cross Bond Klosk. Fdr. 2: 70/3620 SHT128 Based on C.E.G.B. drgs: 16/16322 & 16/16321.


THIS DOCUMENT IS FOR VIEWING PURPOSES ONLY - NOT TO BE TREATED AS THE MASTER DRAWING














Note: For cable water pipe phases reference nos etc on cross sectris 2 to 5 refer cross sectris: 1

Refer dry no -78/1390 & 91.

70/3620 SHT129

Trough construction a base screed by others.





Telecoms/Cable









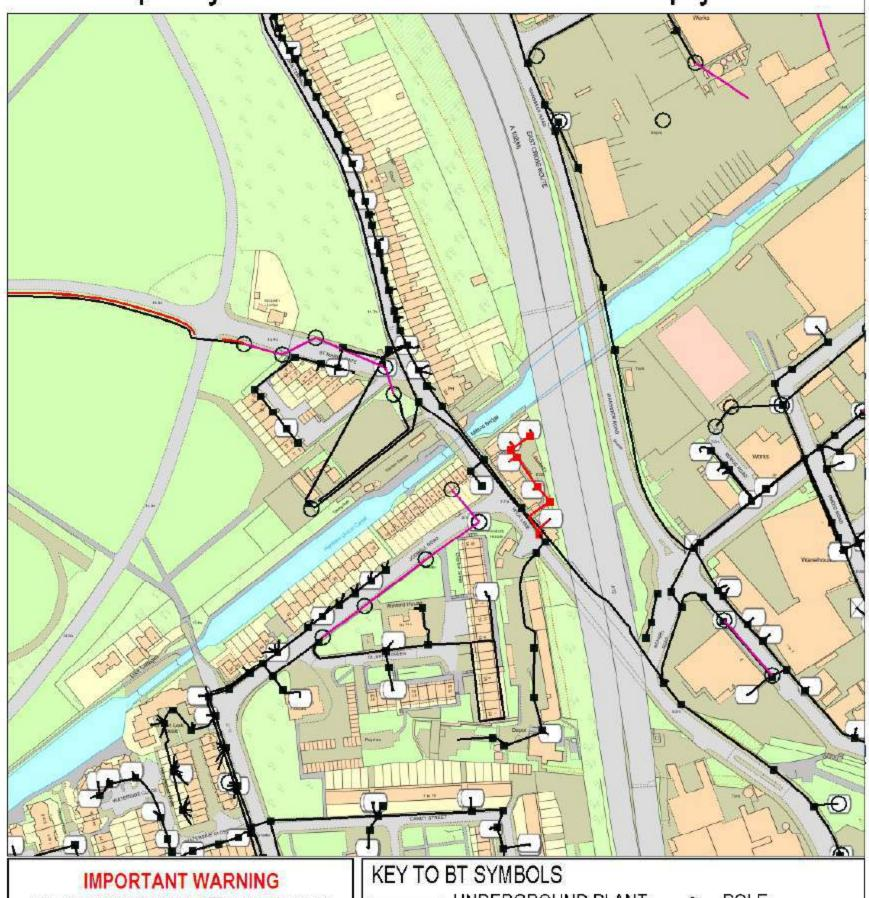








Maps by email Plant Information Reply



Information regarding the location of BT apparatus is given for your assistance and is intended for general guidance only.

No guarantee is given of its accuracy.

It should not be relied upon in the event of excavations or

It should not be relied upon in the event of excavations or other works being made near to BT apparatus which may exist at various depths and may deviate from the marked route. UNDERGROUND PLANT

OVERHEAD PLANT

JOINT BOX

---- DP BOUNDARY

■■■ OTHER BT BOUNDARY

o POLE

☑ CABINET☐ BURIED JOINT

JOINTING POST
---- PROPOSED U/G

PROPOSED O/H
PROPOSED BOX

Other proposed plant is shown using dashed lines. BT symbols not listed above may be disregarded. Existing BT plant may not be recorded. Information valid at the time of preparation.

Reproduced from the Ordnance Survey map by BT by permission of Ordnance Survey on behalf of the Controller of Her Majesty's Stationary Office (C) Crown Copyright British Telecommunications ptc 100028048



BT Ref : ISE09314F

Map Reference : (centre) TQ3690584116 Easting/Northing : (centre) 536905,184116

Issued: 24/03/2015 09:32:06

FOOTNOTE: WARNING IT IS ESSENTIAL THAT YOU CONTACT NATIONAL NETWORK HANDLING CENTRE BY EMAIL BEFORE PROCEEDING WITH ANY WORK IN THE HATCHED AREA





Water and Sewers



















Subtechnics Ltd Technics House Merrow Business Pa,

GUILDFORD GU4 7WA

Search address supplied Growing Concerns Garden Centre

2

Wick Lane London E3 2NA

Your reference GRS00347

Our reference ALS/ALS Standard/2015_2999202

Search date 20 March 2015





Search address supplied: Growing Concerns Garden Centre, 2, Wick Lane, London, E3 2NA

Dear Sir / Madam

An Asset Location Search is recommended when undertaking a site development. It is essential to obtain information on the size and location of clean water and sewerage assets to safeguard against expensive damage and allow cost-effective service design.

The following records were searched in compiling this report: - the map of public sewers & the map of waterworks. Thames Water Utilities Ltd (TWUL) holds all of these.

This searchprovides maps showing the position, size of Tha mes Water assets close to the proposed development and also manhole cover and invert levels, where available.

Please note that none of the charges made for this report relate to the provision of Ordnance Survey mapping information. The replies contained in this letter are given following inspection of the public service records available to this company. No responsibility can be accepted for any error or omission in the replies.

You should be aware that the information contained on these plans is current only on the day that the plans are issued. The plans should only be used for the duration of the work that is being carried out at the present time. Under no circumstances should this data be copied or transmitted to parties other than those for whom the current work is being carried out.

Thames Water do update these service plans on a regular basis and failure to observe the above conditions could lead to damage arising to new or diverted services at a later date.



Waste Water Services

Please provide a copy extract from the public sewer map.

Enclosed is a map s howing the approximate lines of our s ewers. Our plans do n ot show sewer connections from individual properties or any sewers not owned by Thames Water unless specifically annotated otherwise. Rec ords such as "private" pipework are in some cases available from the Building Control De partment of the relevant Local Authority.

Where the Local Authority does not hold such plans it might be advisable to consult the property deeds for the site or contact neighbouring landowners.

This report relates only to sewerage apparatus of Thames Water Utilities Ltd, it does not disclose details of cables and or communications equipment that may be running through or around such apparatus.

The sewer level information contained in this response represents all of the level data available in our existing records. Should you require any further Information, please refer to the relevant section within the 'Furth er Contacts' page found later in this document.

For your guidance:

- The Company is not generally responsible for rivers, watercourses, ponds, culverts
 or highway drains. If any of these are shown on the copy extract they are shown for
 information only.
- Any private sewers or lateral drains which are indicated on the extract of the public sewer map as being subject to an agreement under Section 104 of the Water Industry Act 1991 are not an 'as constructed' record. It is recommended these details be checked with the developer.

Clean Water Services

Please provide a copy extract from the public water main map.

Enclosed is a map showing the approximate positions of our water mains and associated apparatus. Please note that records are not kept of the positions of individual domestic supplies.

For your information, there will be a pressure of at least 10m head at the outside stop valve. If you would like to know the static pressure, please contact our Cus tomer



Centre on The Customer Centre can also arrange for a full flo w and pressure test to be carried out for a fee.

For your guidance:

- Assets other than vested water mains may be shown on the plan, for information only.
- If an extract of the public water main record is enclosed, this will show known public water mains in the vicinity of the property. It should be possible to estimate the likely length and route of any private water supply pipe connecting the property to the public water network.

Payment for this Search

A charge will be added to your suppliers account.



Further contacts:

Waste Water queries

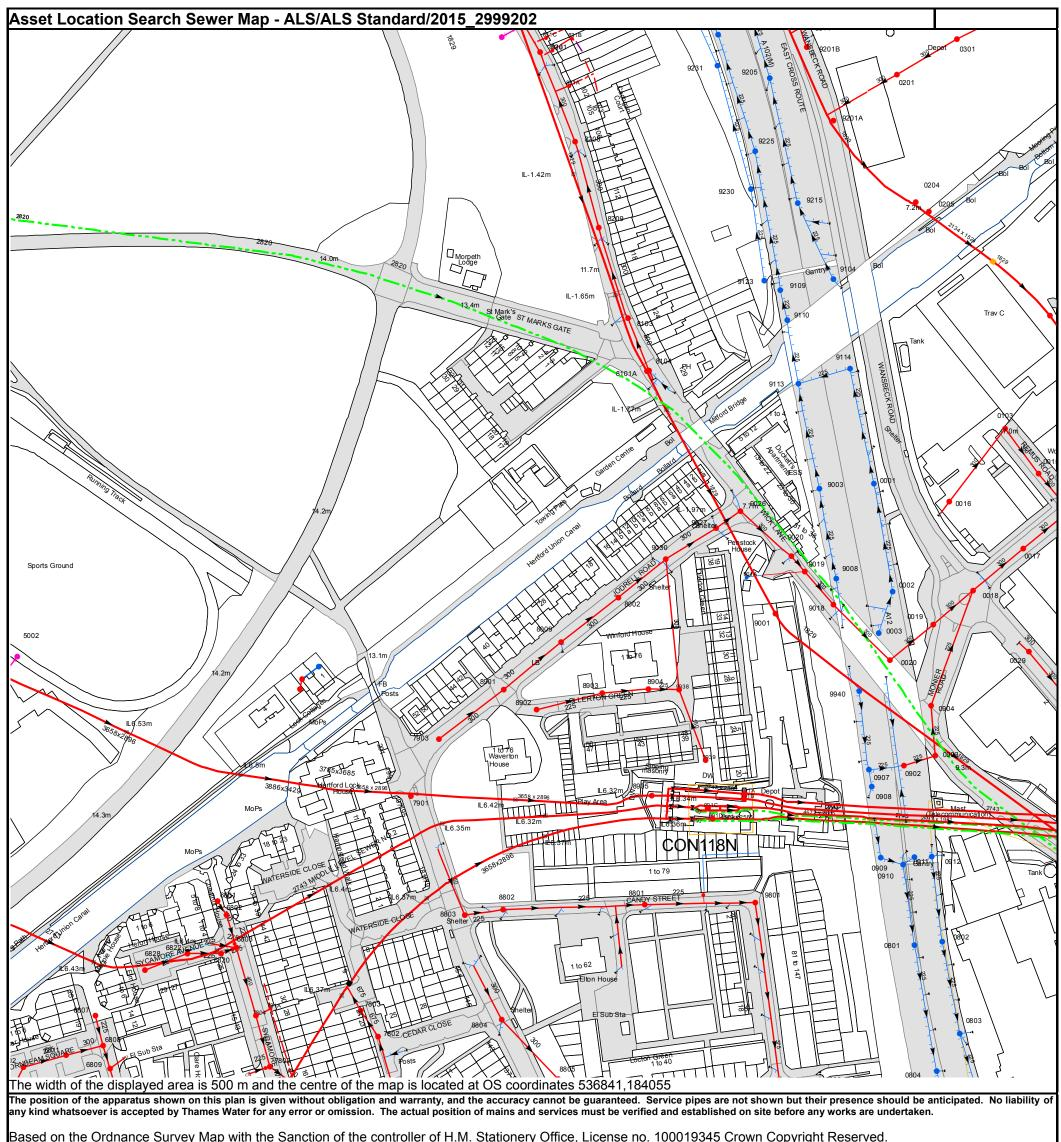
Should you require verification of the inv ert levels of public sewers, by site measurement, you will need to approach the relevant Thames Water Area Network Office for p ermission to lift the appropriate covers. This permission will usually involve you completing a TWOSA form. For further information please contact our Customer Centre on Tel:

Alternatively, a survey can be arranged, for a fee, through our Customer Centre on the above number.

If you have any questions regarding sewer connections, budget estimates, diversions, building over issues or any other questions regarding operational issues please direct them to our service desk. Which can be contacted by writing to:

Clean Water queries

Should you require any advice concerning clean water operational issues or clean water connections, please contact:



Based on the Ordnance Survey Map with the Sanction of the controller of H.M. Stationery Office, License no. 100019345 Crown Copyright Reserved.

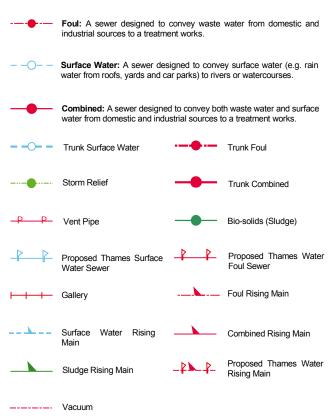
Manhole Reference	Manhole Cover Level	Manhole Invert Level
0029 0205	n/a 7.62	n/a 2.01
0205 0204	7.62 n/a	2.01 n/a
0301	n/a	n/a
8103 8101A	n/a	n/a -1.75
8104	11.02 n/a	-1.75 n/a
9123	n/a	n/a
9109	n/a	n/a
9110 9113	n/a n/a	n/a n/a
9003	n/a	n/a
9104	n/a	n/a
9114 0001	n/a n/a	n/a n/a
0016	n/a	n/a
0103	n/a	n/a
0015 0101B	n/a 7.62	n/a 1.72
8209	n/a	n/a
9215	n/a	n/a
9230 9225	n/a n/a	n/a n/a
8208	n/a	n/a
9201A	6.49	n/a
821A 9205	n/a	n/a n/a
9205 0201	n/a n/a	n/a n/a
9231	n/a	n/a
8201 824B	n/a	n/a
821B 9201B	n/a n/a	n/a n/a
831B	n/a	n/a
831C	n/a	n/a
8301 9340	11.74 n/a	n/a n/a
0902	n/a	n/a
9939	n/a	n/a
0903 8902	n/a	n/a n/a
0904	n/a n/a	n/a
8903	n/a	n/a
9940	n/a	n/a
9938 8901	n/a n/a	n/a n/a
8904	n/a	n/a
0020	n/a	n/a
8003 0003	n/a n/a	n/a n/a
0019	n/a	n/a
9001	7.82	-2.1
9018 8002	n/a n/a	n/a n/a
0002	n/a	n/a
0018	n/a	n/a
9008 901A	n/a n/a	n/a n/a
9019	n/a	n/a
9030	n/a	n/a
9020 0017	n/a n/a	n/a n/a
9027	n/a	n/a
9026	n/a	n/a
6809 5802	n/a n/a	n/a n/a
7805	n/a	n/a
6811	n/a	n/a
6808 7802	n/a n/a	n/a n/a
7804	n/a n/a	n/a n/a
6807	n/a	n/a
7803 781 A	n/a	n/a
781A 6823	n/a n/a	n/a n/a
6828	n/a	n/a
6822	n/a	n/a
6820 6803	n/a n/a	n/a n/a
6802	n/a	n/a
8803	n/a	n/a
6801 7901	n/a 11.79	n/a n/a
7903	n/a	n/a
79AG	n/a	n/a
79AF 70AB	n/a n/a	n/a n/a
5002	14.26	n/a n/a
8804	n/a	n/a
9900	n/a	n/a
8802 8801	n/a	n/a

Manhole Reference	Manhole Cover Level	Manhole Invert Level
981A	n/a	n/a
991C	n/a	n/a
991D	n/a	n/a
991B	n/a	n/a
991A	n/a	n/a
9801	n/a	n/a
0907	n/a	n/a
0908	n/a	n/a
0909	n/a	n/a
0910	n/a	n/a
0911	n/a	n/a
0801	n/a	n/a
0912	n/a	n/a
0804	n/a	n/a
0802	n/a	n/a
0803	n/a	n/a

The position of the apparatus shown on this plan is given without obligation and warranty, and the accuracy cannot be guaranteed. Service pipes are not shown but their presence should be anticipated. No liability of any kind whatsoever is accepted by Thames Water for any error or omission. The actual position of mains and services must be verified and established on site before any works are undertaken.



Public Sewer Types (Operated & Maintained by Thames Water)



Sewer Fittings

A feature in a sewer that does not affect the flow in the pipe. Example: a vent is a fitting as the function of a vent is to release excess gas.



Meter

♦ Vent Column

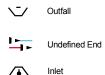
Operational Controls

A feature in a sewer that changes or diverts the flow in the sewer. Example: A hydrobrake limits the flow passing downstream.



End Items

End symbols appear at the start or end of a sewer pipe. Examples: an Undefined End at the start of a sewer indicates that Thames Water has no knowledge of the position of the sewer upstream of that symbol, Outfall on a surface water sewer indicates that the pipe discharges into a stream or river.




member of Property Insight on 0845 070 9148.

6) The text appearing alongside a sewer line indicates the internal diameter of the pipe in milimetres. Text next to a manhole indicates the manhole reference number and should not be taken as a measurement. If you are

unsure about any text or symbology present on the plan, please contact a

Other Symbols

Symbols used on maps which do not fall under other general categories

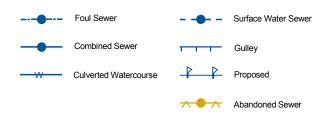


Areas

Lines denoting areas of underground surveys, etc.



Other Sewer Types (Not Operated or Maintained by Thames Water)




Notes:

- 1) All levels associated with the plans are to Ordnance Datum Newlyn.
- 2) All measurements on the plans are metric.
- Arrows (on gravity fed sewers) or flecks (on rising mains) indicate direction of flow.
- Most private pipes are not shown on our plans, as in the past, this information has not been recorded.
- 5) 'na' or '0' on a manhole level indicates that data is unavailable.



Based on the Ordnance Survey Map with the Sanction of the controller of H.M. Stationery Office, License no. 100019345 Crown Copyright Reserved.



3" FIRE

3" METERED

Water Pipes (Operated & Maintained by Thames Water)

Distribution Main: The most common pipe shown on water maps.
With few exceptions, domestic connections are only made to distribution mains.

Trunk Main: A main carrying water from a source of supply to a treatment plant or reservoir, or from one treatment plant or reservoir to another. Also a main transferring water in bulk to smaller water mains used for supplying individual customers.

Supply Main: A supply main indicates that the water main is used as a supply for a single property or group of properties.

Fire Main: Where a pipe is used as a fire supply, the word FIRE will be displayed along the pipe.

Metered Pipe: A metered main indicates that the pipe in question supplies water for a single property or group of properties and that quantity of water passing through the pipe is metered even though there may be no meter symbol shown.

Transmission Tunnel: A very large diameter water pipe. Most tunnels are buried very deep underground. These pipes are not expected to affect the structural integrity of buildings shown on the map provided.

Proposed Main: A main that is still in the planning stages or in the process of being laid. More details of the proposed main and its reference number are generally included near the main.

Valves

General PurposeValve

Air Valve

Pressure ControlValve

Customer Valve

Hydrants

Single Hydrant

Meters

Meter

End Items

Symbol indicating what happens at the end of $\,^{\, L}$ a water main.

Blank Flange
Capped End

Emptying Pit
Undefined End

Customer Supply

Manifold

Fire Supply

Operational Sites

Other
Other (Proposed)
Pumping Station

Booster Station

Service Reservoir
Shaft Inspection

Treatment Works

____ Unknown

Other Symbols

_____ Data Logger

PIPE DIAMETER DEPTH BELOW GROUND

Up to 300mm (12")	900mm (3')
300mm - 600mm (12" - 24")	1100mm (3' 8")
600mm and bigger (24" plus)	1200mm (4')

Other Water Pipes (Not Operated or Maintained by Thames Water)

Other Water Company Main: Occasionally other water company water pipes may overlap the border of our clean water coverage area. These mains are denoted in purple and in most cases have the owner of the pipe displayed along them.

Private Main: Indiates that the water main in question is not owned by Thames Water. These mains normally have text associated with them indicating the diameter and owner of the pipe.

Terms and Conditions

All sales are made in accordance with Thames Water Utilities Limited (TWUL) standard terms and conditions unless previously agreed in writing.

- 1. All goods remain in the property of Thames Water Utilities Ltd until full payment is received.
- 2. Provision of service will be in accordance with all legal requirements and published TWUL policies.
- 3. All invoices are strictly due for payment 14 days from due date of the invoice. Any other terms must be accepted/agreed in writing prior to provision of goods or service, or will be held to be invalid.
- 4. Thames Water does not accept post-dated cheques-any cheques received will be processed for payment on date of receipt.
- 5. In case of dispute TWUL's terms and conditions shall apply.
- 6. Penalty interest may be invoked by TWUL in the event of unjustifiable payment delay. Interest charges will be in line with UK Statute Law 'The Late Payment of Commercial Debts (Interest) Act 1998'.
- 7. Interest will be charged in line with current Court Interest Charges, if legal action is taken.
- 8. A charge may be made at the discretion of the company for increased administration costs.

A copy of Thames Water's standard terms and conditions are available from the Commercial Billing Team (cashoperations@thameswater.co.uk).

We publish several Codes of Practice including a guaranteed standards scheme. You can obtain copies of these leaflets by calling us on

If you are unhappy with our service you can speak to your original goods or customer service provider. If you are not satisfied with the response, your complaint will be reviewed by the Customer Services Director. You can write to him at:

If the Goods or Services covered by this invoice falls under the regulation of the 1991 Water Industry Act, and you remain dissatisfied you can refer your complaint to Consumer Council for Water on 0121 345 1000 or write to them at Consumer Council for Water, 1st Floor, Victoria Square House, Victoria Square, Birmingham, B2 4AJ.



Search Code

IMPORTANT CONSUMER PROTECTION INFORMATION

This search has been produced by Thames Water Property Searches, Clearwater Court, Vastern Road, Reading RG1 8DB, which is registered with the Property Codes Compliance Board (PCCB) as a subscriber to the Search Code. The PCC B independently monitors how registered search firms maintain compliance with the Code.

The Search Code:

- provides protection for homebuyers, sellers, estate agents, conveyancers and mortgage lenders who
 rely on the information included in property search reports undertaken by subscribers on residential
 and commercial property within the United Kingdom
- · sets out minimum standards which firms compiling and selling search reports have to meet
- promotes the best practise and quality standards within the industry for the benefit of consumers and property professionals
- enables consumers and property professionals to have confidence in firms which subscribe to the code, their products and services.

By giving you this information, the search firm is confirming that they keep to the principles of the Code. This provides important protection for you.

The Code's core principles

Firms which subscribe to the Search Code will:

- display the Search Code logo prominently on their search reports
- · act with integrity and carry out work with due skill, care and diligence
- at all times maintain adequate and appropriate insurance to protect consumers
- conduct business in an honest, fair and professional manner
- handle complaints speedily and fairly
- ensure that products and services comply with industry registration rules and standards and relevant laws
- monitor their compliance with the Code

Complaints

If you have a query or complaint about your search, you should raise it directly with the search firm, and if appropriate ask for any complaint to be considered under their formal internal complaints procedure. If you remain dissatisfied with the firm's final response, after your complaint has been formally considered, or if the firm has exceeded the response timescales, you may refer your complaint for consideration under The Property Ombudsman scheme (TPOs). The Ombudsman can award compensation of up to £5,000 to you if he finds that you have suffered actual loss as a result of your search provider failing to keep to the Code.

Please note that all queries or complaints regarding your search should be directed to your search provider in the first instance, not to TPOs or to the PCCB.

TPOs Contact Details

The Property Ombudsman scheme Milford House 43-55 Milford Street Salisbury Wiltshire SP1 2BP Tel: 01722 333306

Fax: 01722 332296 Email: <u>admin@tpos.co.uk</u>

You can get more information about the PCCB from www.propertycodes.org.uk

PLEASE ASK YOUR SEARCH PROVIDER IF YOU WOULD LIKE A COPY OF THE SEARCH CODE



END USER LICENCE AGREEMENT

1 Introduction

By accessing this DATA the End User agrees to abide by the Terms and Conditions of Licence contained herein.

2 Definitions

- LICENSOR emapsite.com Limited (Registered Number 3931726: MASDAR House, 1 Reading Road, Eversley, Hants RG27 0RP) who have been licensed to market the Intellectual Property Rights of others under these terms.
- RESELLER Groundsure Limited and/or their own channel partners
- END USER the person, organisation or company who
 is accessing the DATA, on the basis of these Licence
 terms, having been accepted as a Licensee by Licensor
 and paid the Price due to the Reseller in consideration
 for such Licence, and is identified as the person,
 organisation or company given on the corresponding
 invoice for this product from the Reseller.
- DATA means the Products licensed and made available to the End User by the Licensor as a series of data sets which together provide indicative maps showing the underground assets of Utility Providers for England, Wales and Scotland and compiled by Subtechnics Limited.

3 Grant of licence

The licence granted to the End User is personal, revocable, non-exclusive and non-transferable, limited to Internal Use (as defined in clause 5 below) as the only Permitted Use by the End User and is for a period as specified in the corresponding order invoice from the Reseller. Save as expressly authorised to vary in accordance with clause 5 below, the End User shall be prohibited from:

modifying, translating, format-changing, enhancing, reproducing, copying (except where strictly necessary for system back up), redistributing, disseminating, selling, dealing with, licensing, encumbering, reverse engineering, disassembling or decompiling the DATA, or any part of thereof, except to the extent permitted by law;

using the DATA in any manner for the creation of products or services for Distribution;

using DATA otherwise than for Internal Use;

assigning or dealing with in any way its rights under the End User Contract;

putting, or allowing the DATA (or any Derived Data) to be put on any free, open or public access website; and distributing or granting licences of the DATA (in whatever form) or material derived from DATA (including interrogating DATA), save as expressly varied by relevant part of clause 5 below.

4 Intellectual Property and Copyright

4.1 The End User must acknowledge and agree that all Intellectual Property Rights in the DATA are the absolute property of the Utility Providers (or where relevant

















LOCATION I

Subtechnics Limited or the licensor). Material which is derived, developed or copied from DATA shall be deemed assigned to the relevant Utility Provider as legal and beneficial owner at creation, except as provided in this paragraph. However, where that material is created by End User under relevant Permitted Use by End User authorised by Licensor in accordance with the Agreement, the Intellectual Property in that material shall belong to the End User.

Groundsure

4.2 Copyright statements must be used with DATA as follows:

© Utility Provider (named as applicable) and Subtechnics Limited

5 Permitted use

5.1 PERMITTED USE BY END USER SHALL BE LIMITED TO INTERNAL USE. COMMERCIAL USE SHALL BE PROHIBITED. The meanings of such phrases are set out below.

5.2 Internal Use means the following internal uses by the End User: Without compromising the prohibitions contained in clause 3 above, analysing the DATA against a location or a series of locations to obtain information derived from the DATA such as proximity to underground assets and use of and sharing such information/results of such analysis internally within the End User's legal entity only.

5.3 Commercial Use means use that does not fall under Internal Uses (as above) and involves the provision or any form of Distribution to any third party of the DATA or any material derived from DATA (including Derived Data or Static Data) in connection with, expectation of or anticipation of any direct or indirect commercial benefit or commercial relationship (including a service, broker or agency agreement) and whether or not in return for any consideration (including direct or indirect fee, payment or other benefit), free of charge or for no consideration.

5.4 Derived Data means any material derived from or created using DATA, including where DATA is manipulated, aggregated, integrated, combined, merged, modelled, transformed or processed in or with other data or facilities;

5.5 Static Data means DATA and any data (including Derived Data resulting from Internal Uses presented or included in static format in presentations or reports in hard copy, .pdf or similar format. Static Data does not allow for alteration of the data presented, nor enable any further analysis to be carried out against the data (including against the DATA).

6 Confidentiality

6.1 In this clause 6, 'Confidential Information' means all confidential information disclosed (whether in writing, orally or by another means and whether directly or indirectly) by a Party to the other Party whether before or after the date of this Agreement which might reasonably be considered confidential, including the DATA, information relating to the DATA, and information relating to any of the operations, plans or intentions, clients, contacts, product information, software, data, processes, methods, know-how, trade



secrets, market opportunities and business affairs of a Party. 6.2 Each Party shall treat the other Party's Confidential Information as confidential and shall protect it as such. It shall manage it with not less than the same degree of care as it does its own Confidential Information. In any event where Confidential Information is disclosed in any way by one Party ('Disclosing Party') to the other Party ('Receiving Party'), either before or during the Term of this Agreement or after its expiry or termination for any reason, the Receiving Party shall:

not use Confidential Information for a purpose other than the performance of its obligations under this Agreement; not disclose Confidential Information to any person except with the prior written consent of the Disclosing Party; and make every effort to prevent the use or disclosure of Confidential Information.

6.3 During the term of this Agreement the Receiving Party may disclose Confidential Information solely to the extent that such disclosure is necessary for the purposes of this Agreement, to any of its directors, other officers, employees, End Users, Affiliates, contractors or sub-contractors. Receiving Party shall ensure that persons to whom Confidential Information is disclosed are made aware of and comply with the Receiving Party's obligations of confidentiality as if they were the Receiving Party.

7 Information Access

7.1 In so far as the End User is, or is deemed to be, or acts for and on behalf of or on the authority of a Public Authority for the purposes of the Information Access Regimes: End User acknowledges that the Utility Providers. Subtechnics Limited, Reseller and Licensor consider that DATA is exempted from disclosure because DATA is: proprietary to the Utility Provider and disclosure would harm the interests of the Utility Provider (including its commercial

protected by database rights and other Intellectual Property; confidential and the disclosure of it by the End User would constitute a breach of confidence actionable by the Utility Provider, Subtechnics Limited and/or the Licensor; and confidential commercial or industrial information protected by laws to protect a legitimate economic interest.

7.2 End User shall, in the event it receives a request for information ('Access Request') under the Information Access Regimes pursuant to which the DATA might be disclosed: immediately notify the Reseller of the Access Request and provide the Reseller with full and complete details of the Access Request and the DATA that may be disclosed, together with any other information the Reseller may

consult, as soon as possible within receipt of Access Reguest, with the Reseller as to whether the DATA constitutes information which is exempt from disclosure or publication pursuant to the Information Access Regimes and/or pursuant to the matters set out above;

notify the Reseller immediately of any final decision as to disclosure of the DATA and no less than 72 hours before



any proposed disclosure, as to what if any of the DATA (or any Derived Data) is proposed to be disclosed and co-operate fully and at End User's sole cost with the requirements set out in this paragraph.

7.3 End User shall not disclose the DATA in any publication scheme maintained pursuant to any Information Access Regime without first notifying the Reseller in advance of disclosure in accordance with this paragraph.

7.4 Where the End User is, or is deemed to be, or acts for and on behalf of or on the authority of a Public Authority under the Information Access Regimes and the End User seeks to make disclosure or discloses DATA under the Information Access Regimes without the consent of the Reseller, such disclosure shall entitle the Reseller and/or the Licensor and/or Subtechnics Limited to terminate the End User Contract with immediate effect and without liability on their part.

7.5 The Contracts (Rights of Third Parties) Act 1999 shall apply for the benefit of Subtechnics Limited and the Licensor and the Reseller that Subtechnics Limited and/or the Licensor and/or the Reseller may (but shall have no obligation to) enforce any of the terms in the End User Contract which relate to disclosure under the Information Access Regimes, limitation on liability, use of DATA or infringement of Intellectual Property Rights in the DATA.

8 Termination

- 8.1 The licence must terminate automatically in the event that the End User materially breaches any of the requirement / obligations set out in this End User Licence Agreement. All use of DATA and material derived from DATA shall cease promptly in such event, except as follows:
- Following expiry of the End User Contract, the End User may continue to use limited material created using DATA during the term of its End User Contract. Such material is limited to that which is both properly authorised as relevant Permitted Use by the End User and is in static form, i.e. such that after termination it is not changed, added to, updated, modified in any other way or used in or to create any new, updated, supplemented or modified product, tool, analysis or material.
- Material which is not in static form (including probabilistic modelling and models and output therefrom, which is automatically deemed to be not static) shall not be used after termination of the End User Contract.
- the End User must be prohibited from using DATA (including in Reseller's Product/Service), and from deriving any new, updated, supplemented or modified product, tool or material from DATA. after the date of termination of its End User Contract.
- 8.2 The invalidity or unenforceability of any part of this Agreement shall not prejudice or affect the validity or enforceability of the remainder of the Agreement, which shall remain in full force and effect. If any provision of this Agreement is found to be invalid, illegal or unenforceable but would cease to be so if some part of the provision were deleted or modified, the provision in question shall apply with such minimum modification as may be necessary to make it



















valid, legal and enforceable and still give effect to the commercial intention of the Parties in this Agreement.

9 Fees

9.1 The End User must acknowledge its obligation to pay licence fees to the Reseller. The total price of the Products shall be the Reseller's written quoted price as varied from time to time. The price is exclusive of any applicable Value Added Tax, which the End User shall be additionally liable to pay to Licensors.

9.2 End User shall pay in full on order or shall pay within 30 days of the date of invoice, if accepted for an account with the Reseller. The time of payment shall be of the essence of the Contract. All payments shall be made in full without deduction in respect of any set-off or counterclaim. If the End User fails to make any payment on the due date then without prejudice to any other right or remedy available to Licensors, Licensors shall be entitled to:

cancel the Contract or suspend any deliveries to the End User;

appropriate any payment made by the End User to the DATA; and

charge the End User interest (both before and after any judgment) on the amount unpaid, at the rate of 4 per cent per annum over the base rate for the time being of Barclays Bank PLC.

Licence to DATA is not deemed to commence until payment has been made of the Price in full to Licensors.

10 Liability

10.1 Licensors warrant that the DATA will correspond with its specification at the time of delivery. The above warranty does not extend to any defect resulting from use of the DATA with materials or equipment not supplied by Licensor. The above warranty is given by Licensors subject to the following conditions:

Neither Licensor nor Reseller shall be under any liability in respect of any defect in the DATA arising from any drawing, design or specification supplied by the End User or in respect of any defect arising from failure to follow Licensors' guidance, misuse or alteration of the DATA without Licensors' approval;

Neither Licensor nor Reseller shall be under any liability under the above warranty (or any other warranty, condition or guarantee) if the total price for the DATA has not been paid by the due date for payment; and Except in respect of death or personal injury caused by Licensor or Reseller's negligence, neither Licensor nor Reseller shall be liable to the End User for any consequential loss or damage (whether for loss of profit or otherwise), costs, expenses, or other claim for consequential compensation whatsoever which arises out of or in connection with the supply of the DATA, except as expressly provided in these Conditions.

Except in respect of injury to or death of any person Licensor's and Reseller's aggregate liability for breach of contract, negligence or other default shall not exceed the value of the Contract.



Except as expressed here all warranties, conditions or other terms implied by statute or common law are excluded to the fullest extent permitted by law.

11 Governing Law and Jurisdiction

The End User Contract and any matter, dispute or claim arising from or in connection with the End User Contract in so far as it applies to DATA and its use (including non-contractual disputes or claims) shall be governed by and construed in accordance with English law. The End User must submit to the mediation process prescribed in the Agreement and, subject to that, to the exclusive jurisdiction of the English court.

















Contents		
1	Cover Page	
2	Content & Information	
3	Content & Information	
4	Terms and Conditions	
5	Site Location	
6	Results Schedule	
7	Results Schedule – Response Table	
8	Electricity Results	
9	UK Power Networks	
10	UK Power Networks	
11	UK Power Networks	
12	UK Power Networks	
13	UK Power Networks	
14	UK Power Networks	
15	UK Power Networks	
16	UK Power Networks	
17	UK Power Networks	
18	UK Power Networks	
19	UK Power Networks	
20	UK Power Networks	
21	UK Power Networks	
22	UK Power Networks	
23	UK Power Networks	
24	UK Power Networks	
25	UK Power Networks	
26	UK Power Networks	
27	UK Power Networks	
28	UK Power Networks	
29	UK Power Networks	
30	UK Power Networks	
31	UK Power Networks	
32	UK Power Networks	
33	UK Power Networks	
34	UK Power Networks	
35	UK Power Networks	
36	UK Power Networks	
37	UK Power Networks	
38	UK Power Networks	
39	UK Power Networks	
40	UK Power Networks	
41	UK Power Networks	
42	UK Power Networks	
43	UK Power Networks	
44	UK Power Networks	
45	UK Power Networks	
	UK Power Networks	
46		
	UK Power Networks	
48	UK Power Networks	

40	LIV Dower Networks
49	UK Power Networks
50	UK Power Networks
51	UK Power Networks
52	UK Power Networks
53	UK Power Networks
54	UK Power Networks
55	UK Power Networks
56	UK Power Networks
57	National Grid UK
58	National Grid UK
59	National Grid UK
60	National Grid UK
61	National Grid UK
62	National Grid UK
63	National Grid UK
64	National Grid UK
65	National Grid UK
66	National Grid UK
67	National Grid UK
68	National Grid UK
69	National Grid UK
70	National Grid UK
71	National Grid UK
72	National Grid UK
73	National Grid UK
74	National Grid UK
75	National Grid UK
76	National Grid UK
77	National Grid UK
78	National Grid UK
79	National Grid UK
80	National Grid UK
81	National Grid UK
82	National Grid UK
83	National Grid UK
84	National Grid UK
85	National Grid UK
86	National Grid UK
87	National Grid UK
88	National Grid UK
89	Gas Results
90	National Grid UK
91	National Grid UK
92	National Grid LIK
93	National Grid III
94	National Grid UK
95	National Grid UK
96	National Grid UK
97	National Grid UK
98	National Grid UK

National Grid UK
National Grid UK
Telecoms/Cable Results
BT
Water and Sewer Results
Thames Water
End User Licence Agreement
End User Licence Agreement
End User Licence Agreement
Contents Page
Contents Page
Contents Page